

ORNL/RASA-88/66

M-056

## OAK RIDGE NATIONAL LABORATORY

MARTIN MARIETTA

RESULTS OF THE
RADIOLOGICAL SURVEY
AT
INTERSTATE 80, NORTH RIGHT OF
WAY AT LODI BROOK, LODI,
NEW JERSEY (LJ077)

R. D. Foley L. M. Floyd

MARTIN MARIETTA ENERGY SYSTEMS, INC. FOR THE UNITED STATES DEPARTMENT OF ENERGY This report has been reproduced directly from the best available copy.

Available to DOE and DOE confractors from the Office of Scientific and Technical Information, P.O. Box 62, Oak Ridge, TN 37831; prices available from (615) 576-8401, FTS 626-8401.

Available to the public from the National Technical Information Service, U.S. Department of Commerce, 5285 Port Royal Rd., Springfield, VA 22161.

NTIS price codes—Printed Copy: A03 Microfiche A01

This report was prepared as an account of work sponsored by an agency of the United States Government. Neither the United States Government nor any agency thereof, nor any of their employees, makes any warranty, express or implied, or assumes any legal liability or responsibility for the accuracy, completeness, or usefulness of any information, apparatus, product, or process disclosed, or represents that its use would not infringe privately owned rights. Reference herein to any specific commercial product, process, or service by trade name, trademark, manufacturer, or otherwise, does not necessarily constitute or imply its endorsement, recommendation, or favoring by the United States Government or any agency thereof. The views and opinions of authors expressed herein do not necessarily state or reflect those of the United States Government or any agency thereof.

ORNL/RASA-88/66

#### HEALTH AND SAFETY RESEARCH DIVISION

Nuclear and Chemical Waste Programs (Activity No. AH 10 05 00 0; ONLWCO1)

RESULTS OF THE RADIOLOGICAL SURVEY AT INTERSTATE 80, NORTH RIGHT OF WAY AT LODI BROOK, LODI, NEW JERSEY (LJ077)

R. D. Foley and L. M. Floyd

Date Published - June 1989

### Investigation Team

R. E. Swaja - Measurement Applications and Development Manager W. D. Cottrell - FUSRAP Project Director R. D. Foley - Field Survey Supervisor

#### Survey Team Members

A. C. Butler

R. A. Mathis

M. E. Ward\* W. H. Shinpaugh\*

P. F. Tiner

W. Winton

\*Stone Associates

Work performed by the MEASUREMENT APPLICATIONS AND DEVELOPMENT GROUP

> Prepared by the OAK RIDGE NATIONAL LABORATORY Oak Ridge, Tennessee 37831-6285 operated by MARTIN MARIETTA ENERGY SYSTEMS, INC. for the U. S. DEPARTMENT OF ENERGY under Contract No. DE-AC05-84OR21400

#### CONTENTS

LIST OF FIGURES	•	• •	•	•	•	•	٠	٠	•	•	V
LIST OF TABLES	•		•	•	•	•	•	•	•	•	vii
ACKNOWLEDGMENTS	•		•	•		•	•	•	•	•	ix
ABSTRACT			•	•	•	•	•	•	•	•	xi
INTRODUCTION	•			•	•	•	•	•	•	•	1
SURVEY METHODS	•		•	•	٠	•	•		•	•	2
SURVEY RESULTS	•			•	•	•	•	٠	•	•	2
Gamma Radiation Levels				•	•	•	•	•	•		3
Systematic and Biased Soil Samples		•		•	•	٠	٠	•	•	•	3
Auger Hole Soil Samples and Gamma Logging	•			•	•	•	•	•	•	•	3
SIGNIFICANCE OF FINDINGS	•	•		•	•	•	•	•	•	•	4
DEFEDENCES										_	4

# LIST OF FIGURES

1	North Right of Way at Lodi Brook, Lodi, New Jersey (LJ077), with corresponding measurements one meter above the surface where indicated.	2 ·	5
	where managed:		U
2	Diagram showing locations of soil samples taken at Interstate 80, North Right of Way at Lodi Brook, Lodi, New Jersey (LJ077)		·6
3	Gamma profile for auger hole 1 (LJ077A1) at Interstate 80, North Right of Way at Lodi Brook, Lodi, New Jersey		7
4	Gamma profile for auger hole 2 (LJ077A2) at Interstate 80, North Right of Way at Lodi Brook Lodi New Jersey		•

## LIST OF TABLES

1	Applicable guidelines for protection against radiation	9
2	Background radiation levels for the northern New Jersey area	9
3	Concentrations of radionuclides in soil at Interstate 80, North Right of Way at Lodi Brook, Lodi, New Jersey (LJ077)	10

#### ACKNOWLEDGMENTS

Research for this project was sponsored by the Division of Facility and Site Decommissioning Projects, U.S. Department of Energy, under Contract No. DE-AC05-840R21400 with Martin Marietta Energy Systems, Inc. The authors wish to acknowledge the support of J. E. Baublitz, Acting Director, Office of Remedial Action and Waste Technology; J. J. Fiore, Director, Division of Facility and Site Decommissioning Projects; and members of their staffs. The authors also appreciate the contributions of J. L. Rich, S. W. Hawthorne, B. C. Littleton, and L. J. Jeffers of the Publications Division; M. S. Uziel of the Environmental Information Systems Group; B. S. Ellis, D. A. Roberts, and T. R. Stewart of the Measurement Applications and Development Group; and W. H. Shinpaugh and M. E. Ward of Don Stone Associates for participation in the collection, analyses, editing, and reporting of data for this survey.

## **ABSTRACT**

Maywood Chemical Works (MCW) of Maywood, New Jersey, generated process wastes and residues associated with the production and refining of thorium and thorium compounds from monazite ores from 1916 to 1956. MCW supplied rare earth metals and thorium compounds to the Atomic Energy Commission and various other government agencies from the late 1940s to the mid-1950s. Area residents used the sandlike waste from this thorium extraction process mixed with tea and cocoa leaves as mulch in their yards. Some of these contaminated wastes were also eroded from the site into Lodi Brook. At the request of the U.S. Department of Energy (DOE), a group from Oak Ridge National Laboratory conducts investigative radiological surveys of properties in the vicinity of MCW to determine whether a property is contaminated with radioactive residues, principally <sup>232</sup>Th, derived from the MCW site. The survey typically includes direct measurement of gamma radiation levels and soil sampling for radionuclide analyses. The survey of this site, on the North Right of Way of Interstate 80 at Lodi Brook, Lodi, New Jersey (LJ077), was conducted during 1988.

Results of the survey demonstrated radionuclide concentrations in excess of the DOE Formerly Utilized Sites Remedial Action Program criteria. The radionuclide distributions are typical of the type of material originating from the MCW site.

## RESULTS OF THE RADIOLOGICAL SURVEY AT INTERSTATE 80, NORTH RIGHT OF WAY AT LODI BROOK, LODI, NEW JERSEY (LJ077)\*

#### INTRODUCTION

From 1916 to 1956, process wastes and residues associated with the production and refining of thorium and thorium compounds from monazite ores were generated by the Maywood Chemical Works (MCW), Maywood, New Jersey. During the latter part of this period, MCW supplied rare earth metals and thorium compounds to various government agencies. In the 1940s and 1950s, MCW produced thorium and lithium, under contract, for the Atomic Energy Commission (AEC). These activities ceased in 1956, and, approximately three years later, the 30-acre real estate was purchased by the Stepan Company. The property is located at 100 Hunter Avenue in a highly developed area in Maywood and Rochelle Park, Bergen County, New Jersey.

During the early years of operation, MCW stored wastes and residues in low-lying areas west of the processing facilities. In the early 1930s, these areas were separated from the rest of the property by the construction of New Jersey State Highway 17. The Stepan property, the interim storage facility, and several vicinity properties have been designated for remedial action by the U.S. Department of Energy (DOE).

The waste produced by the thorium extraction process was a sandlike material containing residual amounts of thorium and its decay products, with smaller quantities of uranium and its decay products. During the years 1928 and 1944 to 1946, area residents used these process wastes mixed with tea and cocoa leaves as mulch in their lawns and gardens. In addition, some of the contaminated wastes were apparently eroded from the site into Lodi Brook and carried downstream.

Lodi Brook is a small stream flowing south from Maywood with its headwaters near the Stepan waste storage site. Approximately 150 ft after passing under State Route 17, the stream has been diverted underground through concrete or steel culverts until it merges with the Saddle River in Lodi, New Jersey. Only a small section near Interstate 80 remains uncovered. From the 1940s to the 1970s when the stream was being diverted underground, its course was altered several times. Some of these changes resulted in the movement of contaminated soil to the surface of a few properties, where it is still in evidence. In other instances, the contaminated soil was covered over or mixed with clean fill, leaving no immediate evidence on the surface. Therefore, properties in question may be drilled in search of former stream bed material, even in the absence of surface contamination.

As a result of the Energy and Water Appropriations Act of Fiscal Year 1984, the property discussed in this report and properties in its vicinity contaminated with residues from the former MCW were included as a decontamination research

<sup>\*</sup>The survey was performed by members of the Measurement Applications and Development Group of the Health and Safety Research Division at Oak Ridge National Laboratory under DOE contract DE-AC05-84OR21400.

and development project under the DOE Formerly Utilized Sites Remedial Action Program. As part of this project, DOE is conducting radiological surveys in the vicinity of the site to identify properties contaminated with residues derived from the MCW. The principal radionuclide of concern is thorium-232. The radiological surveys discussed in this report are part of that effort and were conducted, at the request of DOE, by members of the Measurement Applications and Development Group of the Oak Ridge National Laboratory.

A radiological survey of the public North Right of Way of Interstate 80 at Lodi Brook, Lodi, New Jersey, was conducted during 1988. The survey and sampling of the ground surface were carried out on March 10 and May 3, 1988, and the follow-up subsurface investigation was performed on June 9, 1988.

#### SURVEY METHODS

The radiological survey of the property included: (1) a gamma scan of the entire property outdoors, both at the surface and one meter above the surface, (2) collection of surface and subsurface soil samples, and (3) gamma profiles of auger holes. The survey methods followed the plan outlined in Reference 1. No indoor survey measurements were performed.

Using a portable gamma scintillation meter, ranges of measurements were recorded for areas of the property surface and one meter above the surface. If the gamma readings were elevated, a biased soil sample was taken at the point showing the highest gamma radiation level. Systematic soil samples were taken at rarious locations on the property, irrespective of gamma radiation levels.

To define the extent of possible subsurface soil contamination, auger holes were drilled to depths of approximately 3.2 m. A plastic pipe was placed in each hole, and a NaI scintillation probe was lowered inside the pipe. The probe was encased in a lead shield with a horizontal row of collimating slits on the side. This collimation allows measurement of gamma radiation intensities resulting from contamination within small fractions of the hole depth. Measurements were usually made at 15-or 30-cm intervals. If the gamma readings in the hole were elevated, a soil sample was scraped from the wall of the auger hole at the point showing the highest gamma radiation level. The auger hole loggings were used to select locations where further soil sampling would be useful. A split-spoon sampler was used to collect subsurface samples at known depths. In some auger holes, a combination of split-spoon sampling and side-wall scraping was used to collect samples. A comprehensive description of the survey methods and instrumentation has been presented in another report.<sup>2</sup>

#### SURVEY RESULTS

Applicable federal guidelines are summarized in Table 1.3 The normal background radiation levels for the northern New Jersey area are presented in Table 2. These data are provided for comparison with survey results presented in this section. All direct measurement results presented in this report are gross readings; ackground radiation levels have not been subtracted. Similarly, background con-

centrations have not been subtracted from radionuclide concentrations measured in environmental samples.

#### Gamma Radiation Levels

Gamma radiation levels measured during a gamma scan of the surface of the property are given in Fig. 1, with corresponding measurements one meter above the surface where indicated. Gamma exposure rates over the major portion of the property ranged from 5 to 11  $\mu$ R/h. One—meter readings were between 7 and 15  $\mu$ R/h; the normal background level at one meter is 8  $\mu$ R/h for the northern New Jersey area (Table 2). The highest gamma levels were found in an eastern corner of the Right of Way, just west of the exposed section of Lodi Brook; measurements ranged from 13 to 26  $\mu$ R/h at the surface and 15  $\mu$ R/h at one meter above ground (Fig. 1). Three other areas of elevated gamma readings were found on the site. Two were east of the Lodi Brook, reading 12 and 13  $\mu$ R/h. The third was east of the closed parking area, reading 13  $\mu$ R/h.

## Systematic and Biased Soil Samples

Systematic and biased soil samples were taken from various locations on the property for radionuclide analyses. Locations of the systematic (S) and biased (B) samples are shown in Fig. 2, with results of laboratory analyses provided in Table 3. Concentrations of radium, thorium, and uranium in these samples ranged from 0.60 to 2.4 pCi/g, 1.0 to 21 pCi/g, and <0.81 to <11 pCi/g, respectively. All systematic samples and biased radium samples were near or above normal background levels for the northern New Jersey area (Table 2). Biased samples B1A, B4A, and B5A&C were above DOE guidelines for <sup>232</sup>Th (Table 1).

## Auger Hole Soil Samples and Gamma Logging

Varying thicknesses of subsurface soil were sampled from depths of 15 to 305 cm in auger holes (A) drilled at two separate locations indicated in Fig. 2. The results of analyses of these samples are given in Table 3. Concentrations of <sup>226</sup>Ra, <sup>232</sup>Th, and <sup>238</sup>U in soil samples ranged from 0.67 to 2.05, 0.73 to 7.3, and 0.88 to <8.2 pCi/g, respectively. All auger samples were below DOE guideline values for thorium, though most were above normal background for the northern New Jersey area (Tables 1 and 2).

Gamma logging was performed in each auger hole to characterize and further define the extent of possible contamination. The logging technique used here is not radionuclide specific. However, logging data, in conjunction with soil analyses data, may be used to estimate regions of elevated radionuclide concentrations in auger holes when compared with background levels for the area. Following a comparison of these data, it appears that any shielded scintillator readings of 1000 counts per minute (cpm) or greater generally indicate the presence of elevated concentrations of <sup>226</sup>Ra and/or <sup>232</sup>Th. Data from the gamma profiles of the logged auger holes are graphically represented in Figs. 3 and 4. Readings in auger hole 1 were elevated from the surface to 1.4 m, with a maximum of 2618 cpm at 0.8 m. Elevated readings in hole 2 extended from 0.15 m to 1.2 m, with a maximum of 1750 cpm at 0.3 m.

The weas of elevated gamma readings correspond to the greatest concentrations of radionuclides shown in Table 3.

#### SIGNIFICANCE OF FINDINGS

Measurements taken on the North Right of Way of Interstate 80 at Lodi Brook indicate that the property contained residual radioactive material primarily from the <sup>232</sup>Th and <sup>238</sup>U decay chains, with slight contamination from <sup>226</sup>Ra. These radionuclide distributions are typical of the type of material originating from the MCW site. The concentration and extent of <sup>232</sup>Th on this property were in excess of the applicable DOE criteria (Table 1). As shown in Fig. 2, this material was found at sample locations B1, B4, and B5, consistent with the elevated gamma radiation measurements in those areas. Results of this radiological assessment indicate that the property contains residual radioactivity derived from MCW in concentrations that exceed remedial action guidelines.

#### REFERENCES

- 1. W. D. Cottrell, ORNL, to A. J. Whitman, DOE/HQ, correspondence, "Radiological Survey of Private Properties in Lodi, New Jersey" (August 15, 1984).
- T. E. Myrick, B. A. Berven, W. D. Cottrell, W. A. Goldsmith, and F. F. Haywood, Procedures Manual for the ORNL Radiological Survey Activities (RASA) Program, Oak Ridge National Laboratory, ORNL/TM-8600 (April 1987).
- 3. U.S. Department of Energy, Guidelines for Residual Radioactivity at Formerly Utilized Sites, Remedial Action Program and Remote Surplus Facilities Management Program Sites (Rev. 2, March 1987).
- 4. U.S. Department of Energy, Radiological Survey of the Middlesex Municipal Landfill, Middlesex, New Jersey, DOE/EV-00005/20(April 1980).
- 5. T. E. Myrick and B. A. Berven, State Background Radiation Levels: Results of Measurements Taken During 1975-1979, Oak Ridge National Laboratory, ORNL/TM-7343 (November 1981).

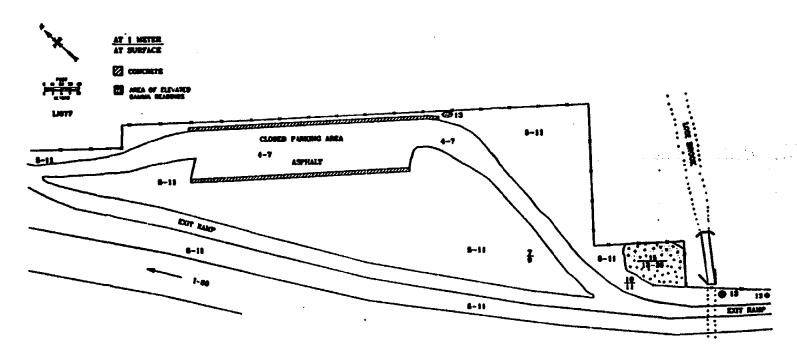


Fig. 1. Gamma radiation levels ( $\mu$ R/h) measured on the surface at Interstate 80, North Right of Way at Lodi Brook, Lodi, New Jersey (LJ077), with corresponding measurements one meter above the surface where indicated.

ORNL-DWG 89-10829

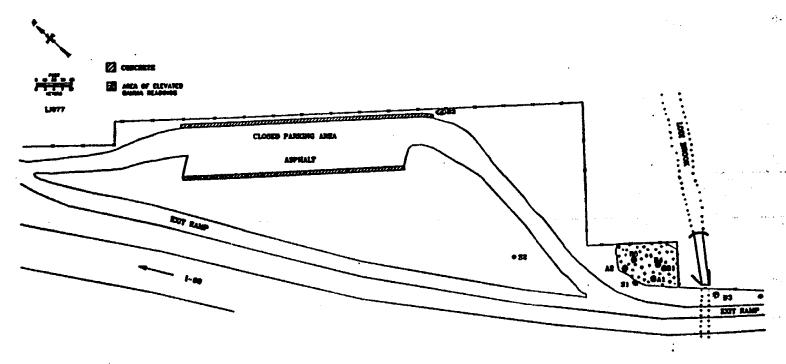
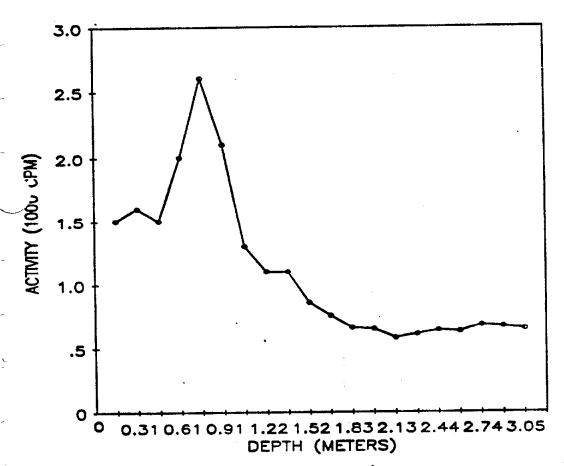


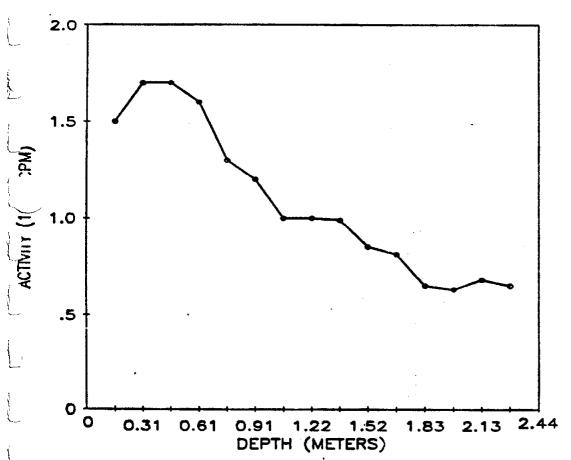
Fig. 2. Diagram showing locations of soil samples taken at Interstate 80, North Right of Way at Lodi Brook, Lodi, New Jersey (LJ077).

ORNL-DWG 89-10630



LJ077A1

Fig. 3. Gamma profile for auger hole 1 (LJ077A1) at Interstate 80, North Right of Way at Lodi Brook, Lodi, New Jersey.



LJ077A2

Fig. 4. Gamma profile for auger hole 2 (LJ077A2) at Interstate 80, North Right of Way at Lodi Brook, Lodi, New Jersey.

Table 1. Applicable guidelines for protection against radiations

Mode of exposure	Exposure conditions	Guideline value		
Radionuclide concentrations in soil	Maximum permissible concentration of the following radionuclides in soil above background levels averaged over 100 m <sup>2</sup> area  232Th 230Th 228Ra 226Ra	5 pCi/g averaged over the first 15 cm of soil below the surface; 15 pCi/g when averaged over 15-cm thick soil layers more than 15 cm below the surface		

<sup>\*</sup>Reference 3.

Table 2. Background radiation levels for the northern New Jersey area

Type of radiation measurement or sample	Radiation level or radionuclide concentration		
Gamma exposure at 1 m above ground surface (μR/h)	8*		
Concentration of radionuclides			
in soil (pCi/g) 232Th	0.94		
2381	0.9		
<sup>226</sup> Ra	0.9		

Reference 4. Reference 5.

Table 3. Concentrations of radionuclides in soil at Interstate 80, North Right of Way at Lodi Brook, Lodi, New Jersey (LJ077)

	• • v •	Radionuclide concentration (pCi/g)				
Sample*	Depth (cm)	226Rab	232Th	238178		
		Systematic san	aples <sup>c</sup>			
S1A S1B S1C S1D S2A S2B	0-15 15-30 30-45 45-60 0-15 15-30	1.1 ±0.05 0.88±0.06 0.79±0.1 0.82±0.02 0.78±0.05 0.60±0.08	2.6 ±0.07 2.3 ±0.2 2.1 ±0.2 1.2 ±0.02 1.8 ±0.06 1.0 ±0.06	<3.5 <1.7 4.3 ±2 <2.1 <1.9 <0.81		
		Biased samp	les <sup>d</sup>			
B1A B1B B2A B2B B2C B3A B3B B3C B4A B4B B4C B4D B4E B5A B5B B5C B5D B5E	0-15 15-30 0-15 15-30 30-45 0-15 15-30 30-45 45-60 60-75 0-15 15-30 30-45 45-60 60-75	2.0 ±0.2 2.1 ±0.12 0.83±0.03 1.0 ±0.1 0.76±0.2 0.92±0.02 0.75±0.07 0.77±0.1 1.3 ±0.07 1.3 ±0.4 1.2 ±0.1 1.3 ±0.05 1.1 ±0.09 1.1 ±0.04 1.2 ±0.1 2.4 ±0.4 1.4 ±0.4 1.4 ±0.05 1.1 ±0.1	9.5 ±1.2 11 ±0.14 4.0 ±0.2 5.6 ±0.2 1.9 ±0.4 4.1 ±0.04 2.0 ±0.05 1.7 ±0.05 8.5 ±0.2 9.7 ±0.3 7.9 ±0.2 7.9 ±0.1 4.6 ±0.2 6.1 ±0.08 6.9 ±0.3 21 ±0.7 8.2 ±0.1 4.9 ±0.09	4.7 ±1 2.7 ±0.7 <2.0 <2.7 <3.2 <2.6 <0.95 0.99±1 <11 <7.0 3.0 ±3 <8.0 <1.4 <6.0 <2.5 <9.0 <8.0 <3.5		
B5F	<b>75–</b> 85	$1.1 \pm 0.07$	5.4 ±2	2.1 ±2		
		Auger samp	les <sup>e</sup>			
A1A A1B A1C A1D A1E A1F A1G A1H	60-75 75-90 90-105 105-120 120-135 135-150 150-165 165-185	1.3 ±0.1 1.2 ±0.18 1.2 ±0.08 1.4 ±0.10 1.1 ±0.03 0.99±0.04 1.35±0.04 1.1 ±0.08	6.0 ±0.2 5.9 ±0.42 5.0 ±0.08 7.3 ±0.43 2.3 ±0.07 4.2 ±0.36 5.47±0.09 2.98±0.05	1.8 ±3 <4.5 7.2 ±3.9 <2.4 4.0 ±1.3 6.7 ±2.2 <8.2 2.9 ±2.6		

Table 3. (Continued)

		Radionuclide concentration (pCi/g)				
Sample <sup>e</sup>	Depth (cm)	226Ra8	232 Th	238U 5		
 A1I	185–195	1.4 ±0.01	1.05±0.02	2.7 ±0.5		
A1J	195-215	$1.5 \pm 0.009$	1.08±0.02	$2.1 \pm 0.4$		
A1K	215-225	$1.37\pm0.02$	1.63±0.04	3.20±0.2		
A1L	225- <b>245</b>	$0.67\pm0.01$	0.73±0.03	1.16±0.4		
A1M	245-255	$0.77\pm0.008$	1.01±0.01	1.03±0.29		
A1N	<b>275–2</b> 90	$0.82 \pm 0.007$	1.36±0.03	0.96±0.2		
A1P	<b>290–3</b> 05	$0.76\pm0.02$	$1.02\pm0.03$	<2.8		
A2A	60-75	$1.3 \pm 0.06$	$5.5 \pm 0.29$	<6.3		
A2B	105-120	$1.34\pm0.03$	4.04±0.06	<4.9		
A2C	120-135	1.14±0.06	$2.7 \pm 0.05$	2.9 ±0.50		
A2D	135-150	2.05±0.03	1.25±0.04	6.43±1.2		
A2E	150-165	$1.3 \pm 0.01$	$2.6 \pm 0.02$	2.7 ±0.45		
A2F	165-185	$1.5 \pm 0.02$	$1.2 \pm 0.006$	2.5 ±0.83		
A2G	185-195	1.6 ::0.01	$1.1 \pm 0.02$	0.88±0.45		
A2H	195- <b>215</b>	1.4 ±0.009	1.2 ±0.02	1.9 ±0.27		
A2I	215-225	$1.31\pm0.02$	1.03±0.03	1.81±0.46		
<b>A2J</b>	225-245	0.75±0.007	0.96±0.01	1.43±0.49		
A2K	45-60	1.2 ±0.04	$3.2 \pm 0.09$	<7.0		
A2L	30-45	1.2 ±0.04	4.3 ±0.09	<6.8		
A2M	1530	1.3 ±0.1	3.7 ±0.4	<4.5		

<sup>\*</sup>Locations of soil samples are shown on Fig. 2.

sure.

Biased samples are taken from areas shown to have elevated gamma

Indicated counting error is at the 95% confidence level (±2\sigma). 
Systematic samples are taken at locations irrespective of gamma expo-

Auger samples are those taken from holes drilled to further define the depth and extent of radioactive material. Holes are drilled where the surface may or may not be contaminated.

### INTERNAL DISTRIBUTION

- 1. B. A. Berven
- 2. R. F. Carrier
- 3. W. D. Cottrell
- 4. A. G. Croff
- 5. J. W. Crutcher
- 6. L. M. Floyd
- 7-11. R. D. Foley
  - 12. S. V. Kaye

- 13. P. Y. Lu
- 14. P. T. Owen
- 15-17. R. E. Swaja
  - 18. J. K. Williams
  - 19. Central Research Library
  - 20. IR&A Publications Office
  - 21. Laboratory Records RC
  - 22. Y-12 Technical Library

## **EXTERNAL DISTRIBUTION**

- 23. J. D. Berger, Oak Ridge Associated Universities, P.O. Box 117, Oak Ridge, TN 37831
- 24. R. W. Doane, Eberline, Inc., 800 Oak Ridge Turnpike, P.O. Box 350, Oak Ridge, Tn 37831
- 25. J. J. Fiore, U.S. Department of Energy, 19901 Germantown Road, Germantown, MD 20874
- 26-28. G. K. Hovey, Bechtel National, Inc., 800 Oak Ridge Turnpike, P.O. Box 350, Oak Ridge, TN 37831
  - 29. L. R. Levis, Roy F. Weston, Inc., 20030 Century Blvd., Germantown, MD 20874
  - 30. G. P. Turi, U.S. Department of Energy, 19901 Germantown Road, Germantown, MD 20874
  - 31. J. W. Wagoner, U.S. Department of Energy, 19901 Germantown Road, Germantown, MD 20874
- 32-34. Andrew Wallo III, U.S. Department of Energy, 19901 Germantown Road, Germantown, MD 20874
  - 35. Office of Assistant Manager, Energy Research and Development, Oak Ridge Operations Office, P.O. Box 2001, Oak Ridge, TN 37831-8600
- 36-37. Office of Scientific and Technical Information, DOE, P.O. Box 62, Oak Ridge, TN 37831