M-298 112617 01 112546 01

Formerly Utilized Sites Remedial Action Program (FUSRAP)

ADMINISTRATIVE RECORD

for Maywood, New Jersey



U.S. Department of Energy

94-033



Department of Energy

Oak Ridge Operations P.O. Box 2001 Oak Ridge, Tennessee 37831- 8723

January 21, 1994

Mr. Jeffrey Gratz Site Manager U. S. Environmental Protection Agency Region II 26 Federal Plaza New York, New York 10278

Dear Mr. Gratz:

MAYWOOD SITE - PLAN FOR RADON AND GAMMA RADIATION MEASUREMENTS AT COMMERCIAL PROPERTIES

Enclosed for your information are three copies of the Plan for Radon and Gamma Radiation Measurements at the Commercial Properties of the Maywood Site.

Per agreement, additional measurements of radon and gamma radiation levels at commercial properties are being collected for validating the phased approach to addressing the Maywood site. The New Jersey Department of Environmental Protection and Energy's "Guidelines for Testing for Radon in Non-Residential Buildings" was used as the primary guidance for preparing this plan. Since the purpose of these measurements is not to implement a comprehensive radon survey per the New Jersey guidelines, but rather to gather sufficient data for the remedial action decision-making process, the plan modifies the state guidelines where appropriate.

Since we wish to proceed with this work in February, please return any comments you might have by Friday, February 4, 1994. Please contact me at (615) 576-5724 if you have any questions.

Sincerely,

M. Cange

Susan M. Cange, Site Manager Former Sites Restoration Division

Enclosures

94-033



Department of Energy

Oak Ridge Operations P.O. Box 2001 Oak Ridge, Tennessee 37831- 8723

January 21, 1994

Mr. Nicholas Marton Site Manager New Jersey Department of Environmental Protection and Energy 410 East State Street Trenton, New Jersey 08625

Dear Mr. Marton:

MAYWOOD SITE - PLAN FOR RADON AND GAMMA RADIATION MEASUREMENTS AT COMMERCIAL PROPERTIES

Enclosed for your information are three copies of the Plan for Radon and Gamma Radiation Measurements at the Commercial Properties of the Maywood Site.

Per an agreement between the U.S. Environmental Protection Agency Region II and DOE, additional measurements of radon and gamma radiation levels at commercial properties are being collected for validating the phased approach to addressing the Maywood site. The New Jersey Department of Environmental Protection and Energy's "Guidelines for Testing for Radon in Non-Residential Buildings" was used as the primary guidance for preparing this plan. Since the purpose of these measurements is not to implement a comprehensive radon survey per the New Jersey guidelines, but rather to gather sufficient data for the remedial action decision-making process, the plan modifies the state guidelines where appropriate.

Since we plan to proceed with this work in February, please return any comments you might have by Friday, February 4, 1994. Please contact me at (615) 576-5724 if you have any questions.

Sincerely,

~ M. Campe

Susan M. Cange, Site Manager Former Sites Restoration Division

Enclosures

Formerly Utilized Sites Remedial Action Program (FUSRAP) Contract No. DE-AC05-91OR21949

Plan for Radon and Gamma Radiation Measurements at the Commercial Properties of the Maywood Site

Maywood, New Jersey

January 1994



4.146 3711.1

Printed on recycled/recyclable paper



PLAN FOR RADON AND GAMMA RADIATION MEASUREMENTS AT THE COMMERCIAL PROPERTIES OF THE MAYWOOD SITE MAYWOOD, NEW JERSEY

JANUARY 1994

Prepared For

United States Department of Energy

Oak Ridge Operations Office

Under Contract No. DE-AC05-910R21949

By

Bechtel National, Inc. Oak Ridge, Tennessee

Bechtel Job No. 14501

CONTENTS

		Page
FIGURES		iv
TABLES		vi
1.0 INTRODUCTION		. 1
 2.0 SAMPLING APPROACH AND RATIONALE		
Measurements	•••	. 6 27
 2.1.3 Objective 3: Determine Need for Followup Radon Measurements 2.2 FIELD NOTES AND DOCUMENTATION 		
3.0 QUALITY CONTROL		. 37
REFERENCES	• • •	. 38

Ľ

L

L

L

Ľ

Ł

I

iii

FIGURES

Figure	Title	Page
1-1	Locations of Properties that Comprise the Maywood Site	2
2-1	Areas of Contamination at the New Jersey Vehicle Inspection Station Property	8
2-2	Areas of Contamination at 160 and 174 Essex Street	9
2-3	Areas of Contamination at the Hunter Douglas Property	10
2-4	Areas of Contamination at the Sunoco Station Property	11
2-5	Areas of Contamination at the Federal Express Property	12
2-6	Areas of Contamination at 205 Maywood Avenue	13
2-7	Areas of Contamination at Essex Street and State Route 17	14
2-8	Areas of Contamination at 200 State Route 17	15
2-9	Areas of Contamination at 80 Hancock Street	16
2-10	Areas of Contamination at 100 Hancock Street	17
2-11	Areas of Contamination at 80 Industrial Road	18
2-12	Areas of Contamination at 113 Essex Street	19
2-13	Areas of Contamination at the Sears Property	20
2-14	Areas of Contamination at the Gulf Station Property	21
2-15	Areas of Contamination at the DeSaussure Property	22
2-16	Areas of Contamination at the Stepan Property	23
2-17	Areas of Contamination at the Bergen Cable Property	24
2-18	Areas of Contamination at Kennedy Park	25
2-19	Areas of Contamination at Fire Station No. 2	26
2-20	Gamma Exposure Rate Survey Form	28

J

1

iv

FIGURES

(continued)

Figure	Title	Page
2-21	Radon Canister Label	33
2-22	Field Sample Collection Form	35

Ľ

L

1 :

v

TABLES

Table	Title	Page
1-1	Commercial Properties	3
1-2	Commercial Properties not Included in Sampling Effort	5
2-1	Minimum Number of Detectors	30

L

vi

1.0 INTRODUCTION

In 1974, the Atomic Energy Commission (AEC), a predecessor agency to the U.S. Department of Energy (DOE), instituted the Formerly Utilized Sites Remedial Action Program (FUSRAP), a program now managed by DOE. The objective of FUSRAP is to identify and clean up or otherwise control sites where residual radioactive contamination (exceeding current guidelines) remains from activities carried out under contract to the Manhattan Engineer District and AEC. In addition to these sites, the U.S. Congress authorized DOE to undertake remedial actions at four other sites where commercial operations had resulted in radioactive contamination of the environment. One of these four sites is located in Maywood, New Jersey.

The Maywood Chemical Works plant extracted thorium and rare earths from monazite sand from 1916 to 1959. The extracted material was used for manufacturing industrial products such as mantles for gas lanterns. Operations at the plant resulted in contamination of numerous properties in Maywood, Rochelle Park, and Lodi, including the property previously owned by Maywood Chemical Works (now owned by the Stepan Company); the DOE-owned property referred to as the Maywood Interim Storage Site (MISS); and residential, commercial, and governmental vicinity properties (Figure 1-1). To organize and segment the investigation and remedial actions at these properties, DOE has grouped them into four operable units:

- Stepan Company property
- MISS property
- Residential properties
- Commercial and governmental properties.

These four operable units comprise the Maywood site.

This plan, prepared by DOE, will direct the field work for the radon and gamma radiation investigation at 19 commercial properties. These properties are listed in Table 1-1. Data obtained during this investigation will be used to support the evaluation of remedial alternatives for the sites. These data are being collected to ensure that site conditions have

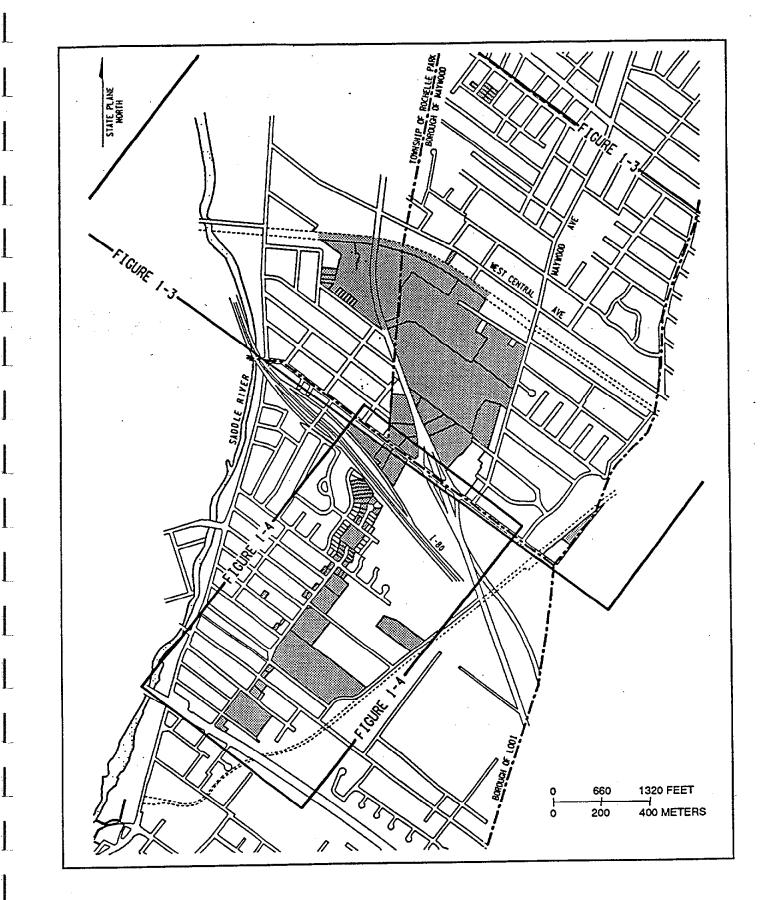


Figure 1-1 Locations of Properties that Comprise the Maywood Site

Table 1-1

Commercial Properties

Company	Address	Characterization Report
New Jersey Vehicle Inspection Station	8 Mill Street, Lodi	BNI 1987a
National Community Bank	160/174 Essex Street, Lodi	BNI 1989a
Hunter Douglas	87-99 Route 17 North, Maywood	BNI 1987b
Sunoco Station	167 Route 17 North, Maywood	BNI 1987c
Federal Express	137 Route 17 North, Maywood	BNI 1987d
Myron Manufacturing	205 Maywood Avenue, Maywood	BNI 1992a
Joseph Muscarelle	Route 17 and Essex Street, Maywood	BNI 1992a
Sears Truck Repair Center	200 Route 17 South, Maywood	BNI 1992a
Airco Medical	80 Hancock Street, Lodi	BNI 1989b
Appleton Electric (Heather Hill)	100 Hancock Street, Lodi	BNI 1989c
Flint Ink	80 Industrial Road, Lodi	BNI 1989d
National Community Bank	113 Essex Street, Maywood	BNI 1992a
Sears Distribution Center	149-151 Maywood Avenue, Maywood	BNI 1987e
Gulf Station	239 Route 17 North, Maywood	BNI 1989e
DeSaussure Property	23 W. Howcroft Avenue, Maywood	BNI 1989f
Stepan Property	100 West Hunter Avenue, Maywood	BNI 1992a
Bergen Cable	170 Gregg Street, Lodi	Kannard 1987
John F. Kennedy Municipal Park	Money and Sidney Streets, Lodi	BNI 1989g
Fire Station No. 2	Kennedy Drive, Lodi	BNI 1989h

not changed since the initial characterization was performed and to collect additional data on some of the properties. Some of the remedial alternatives being considered by DOE will result in contaminated soil being left in place under the buildings; the data will also be used to evaluate the dose and risk to current and future occupants. DOE and the Environmental Protection Agency (EPA), in its oversight role for activities at the Maywood site, have agreed that the data are necessary to support a selected remedial action alternative.

Radon measurement activities conducted in the State of New Jersey are governed by the New Jersey Department of Environmental Protection and Energy (NJDEPE). Because these data are being collected to support the remedial investigation/feasibility study (RI/FS) and were not requested by the property owners, the radon test will not comply with all aspects of the New Jersey requirements. DOE has reviewed the requirements and used them as guidelines in preparing this plan.

Some commercial properties are empty lots and not normally occupied; therefore, no sampling activities will be conducted at these properties. Table 1-2 lists these properties.

The sampling activities described in this plan are intended to perform a screening level for indoor radon concentrations at nineteen commercial properties. If radon concentrations equal or exceed the DOE-recommended value of 3 pCi/L, long-term integrated radon concentration sampling will be performed. (The State of New Jersey and EPA recommend using a value of 4 pCi/L; however, DOE will use the more conservative value of 3 pCi/L). Both indoor and outdoor gamma exposure rate measurements will be taken at all properties.

Table 1-2

Commercial Properties not Included in Sampling Effort

Company	Address	Characterization Report
Ballod Associates	Route 17, Rochelle Park	BNI 1985a
Scanel	Essex Street, Maywood	BNI 1985b
Municipal Property	New Jersey Route 17, Maywood and Rochelle Park	BNI 1986a
New York, Susquehanna, and Western Railroad Property Western right-of-way)	Maywood	BNI/ 1986b
Firemen's Memorial Park	Garibaldi Avenue, Lodi	BNI 1989j
Schenk Chevrolet	72 Sidney Street, Lodi	BNI 1989k
Municipal Property	Interstate 80 (Right-of-way), Lodi	BNI 19891

2.0 SAMPLING APPROACH AND RATIONALE

The additional data to be collected at the 19 commercial properties will provide a better understanding of the contaminant conditions at the properties and will be used to determine whether measures are necessary to protect workers. Specific data and data requirements for the 19 commercial properties are summarized below.

- Surface and subsurface soil concentration data are available for uranium-238, radium-226, and thorium-232. No additional soil data are required.
- Limited gamma exposure rate measurements at the 19 commercial properties are available. Additional measurements will be taken at each of the commercial properties.
- Limited data on indoor radon concentrations are available. Radon measurements will be taken at each of the commercial properties.

The following sections delineate the data requirements for the commercial properties and describe the technical approach that will be implemented.

2.1 DATA REQUIREMENTS FOR COMMERCIAL PROPERTIES

The primary objectives for the 19 commercial properties are:

- Objective 1: Obtain outdoor gamma exposure rate measurements
- Objective 2: Determine indoor radon concentrations
- Objective 3: Determine need for followup radon measurements

2.1.1 Objective 1: Obtain Outdoor Gamma Exposure Rate Measurements

Approximately five exterior and two interior gamma exposure rate measurements per property will be obtained using a pressurized ionization chamber (PIC). The number of sampling locations may vary according to the size of the property. The PIC instrument is a

tripod-mounted device that consists of a chamber filled with gas and an electrometer. As radiation passes through the gas-filled chamber, ion pairs are produced by the absorbed energy. These ion pairs produce a current that is measured by the electrometer and is proportional to the exposure rate.

Before any measurements are taken, an access agreement will be negotiated with each property owner to grant DOE permission to enter the property and to protect the interest of the property owner. After these access agreements are obtained, field personnel will contact each property owner to request an appointment to obtain gamma exposure measurements. Figures 2-1 through 2-19 show the approximate locations where outdoor gamma exposure rate measurements will be taken for each property. The measurement locations were chosen so that exposure rates could be measured in areas where workers might spend part of their time (i.e., doorways, parking lots). In addition, some measurement locations are biased to be over suspected areas of surface and subsurface radioactive contamination. Indoor gamma measurement locations will be taken in areas normally occupied by workers.

If contamination extends beneath the building as shown in some of the figures, field personnel will obtain a portion of the measurements above the contaminated area. The number of exposure rate measurements taken above the contaminated area will be proportional to the total contaminated area of the site (i.e., if 20 percent of the building floor area lies above suspected contaminated soil, then 20 percent of the indoor exposure rate measurements will be taken over the contaminated areas in order to obtain representative exposure rates for the entire building). The data from the gamma exposure rate measurements will be used to determine whether the dose to workers exceeds the DOE limit of 100 mrem/yr above background and whether exposure rates exceed the DOE limit of 20 μ R/hr. DOE will obtain information from each property owner about the work shifts, the number of employees, and any other information that might be useful in performing dose calculations.

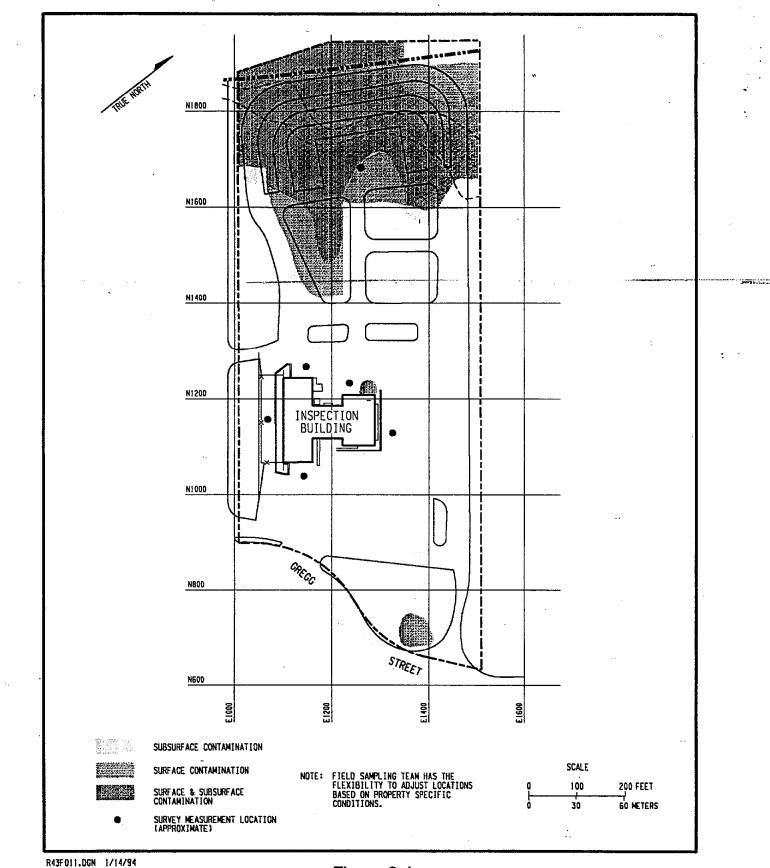
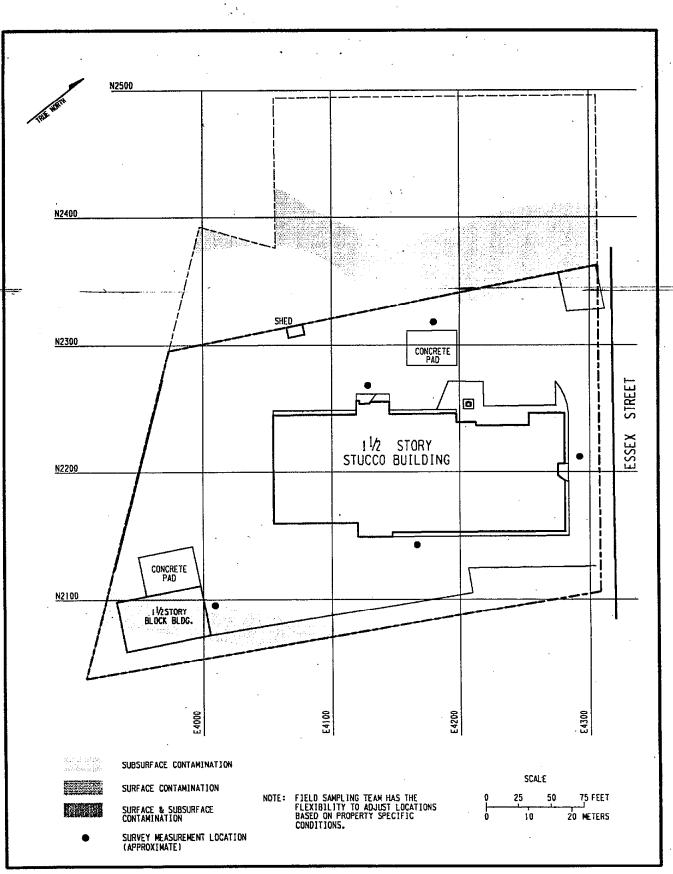


Figure 2-1 Areas of Contamination at the New Jersey Vehicle Inspection Station Property



R43F004.DGN 12/29/93

Figure 2-2 Areas of Contamination at 160 and 174 Essex Street

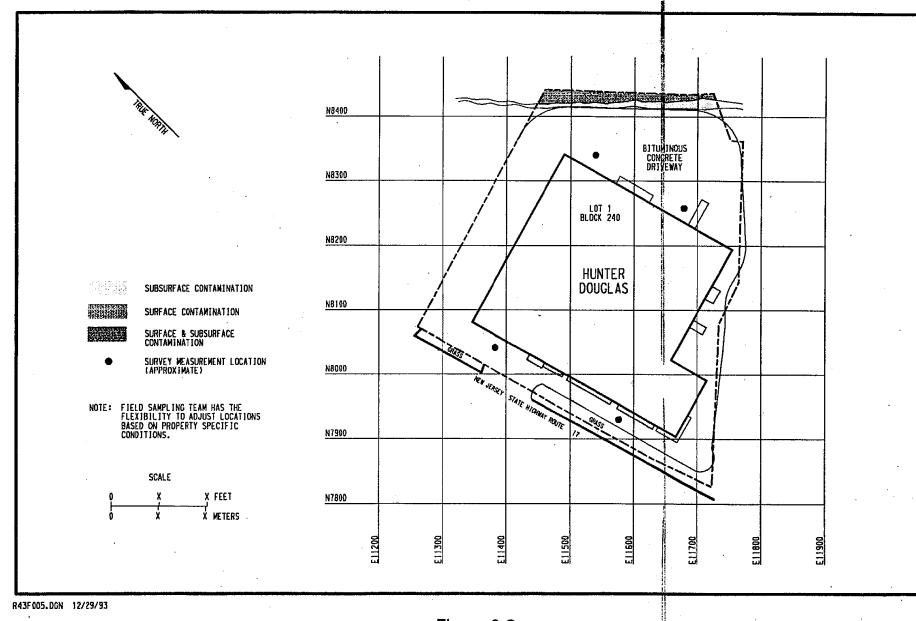


Figure 2-3 Areas of Contamination at the Hunter Douglas Property

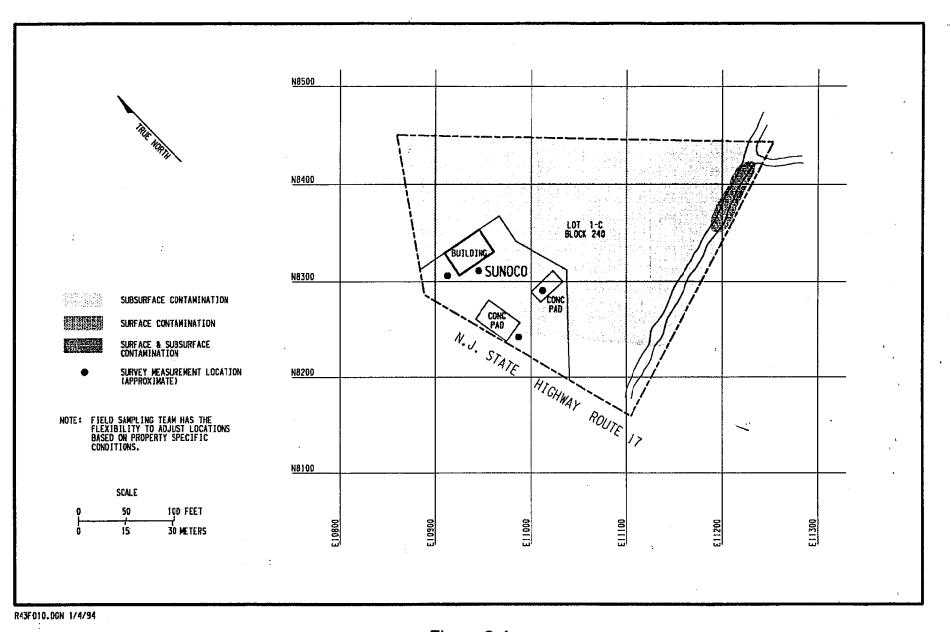
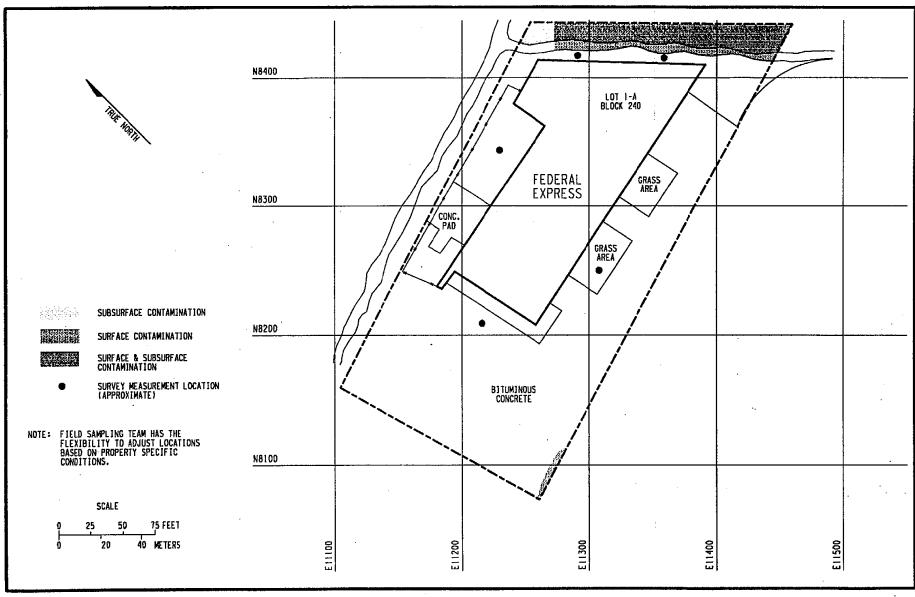


Figure 2-4 Areas of Contamination at the Sunoco Station Property

۰,

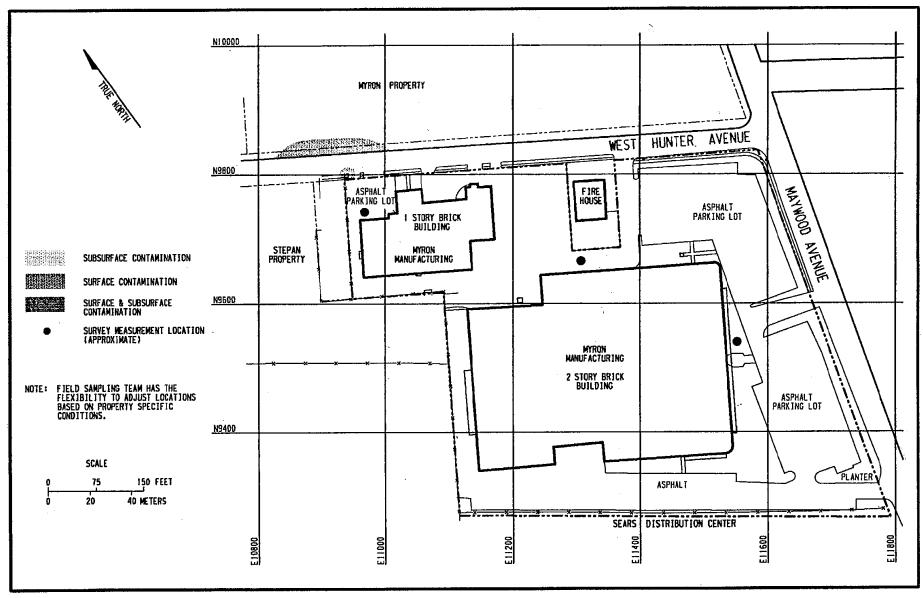
- 5



R43F009.DCN 1/14/94

Figure 2-5 Areas of Contamination at the Federal Express Property

٠.



R43F015.DGN 1/14/94

Figure 2-6 Areas of Contamination at 205 Maywood Avenue

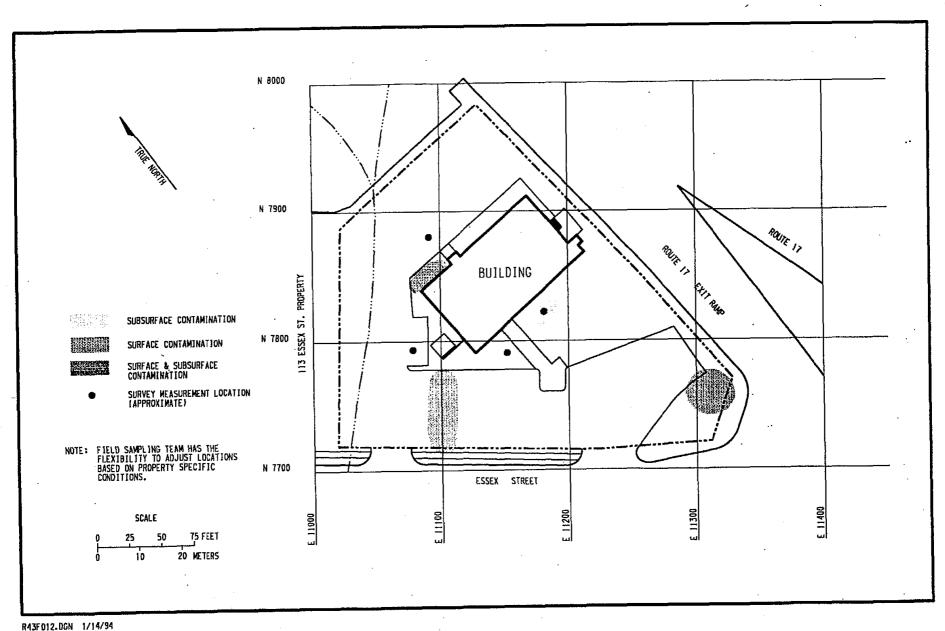
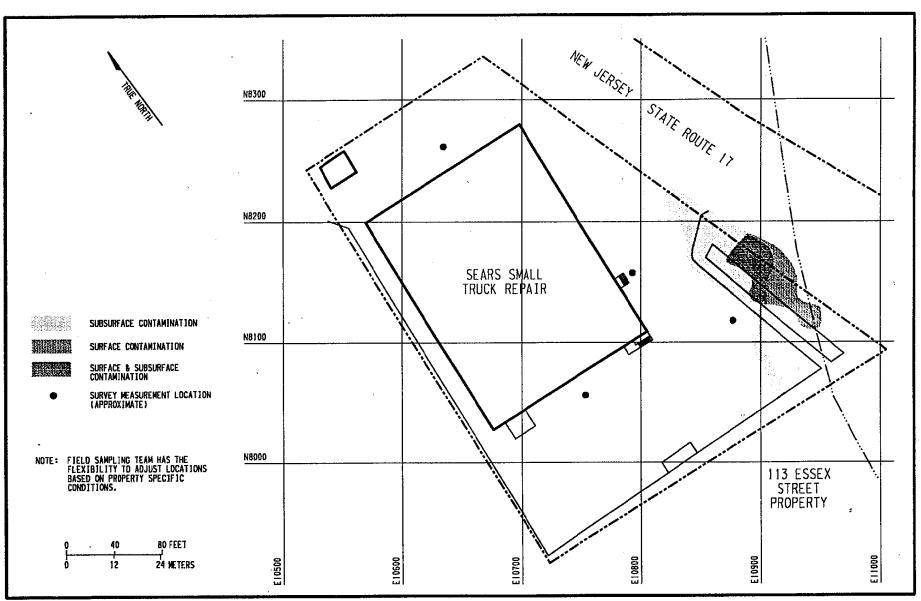


Figure 2-7 Areas of Contamination at Essex Street and State Route 17



R43F013.DGN 1/14/94

Figure 2-8 Areas of Contamination at 200 State Route 17

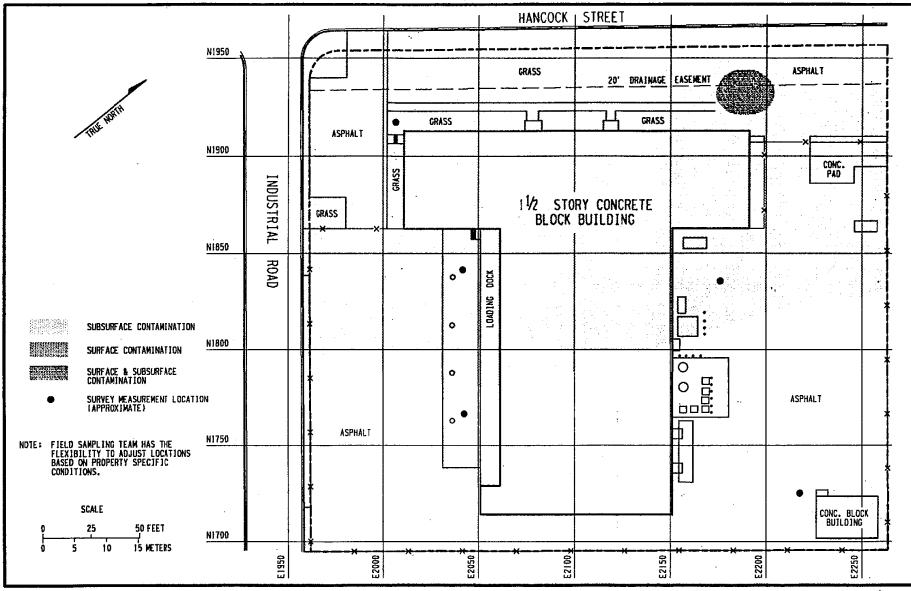
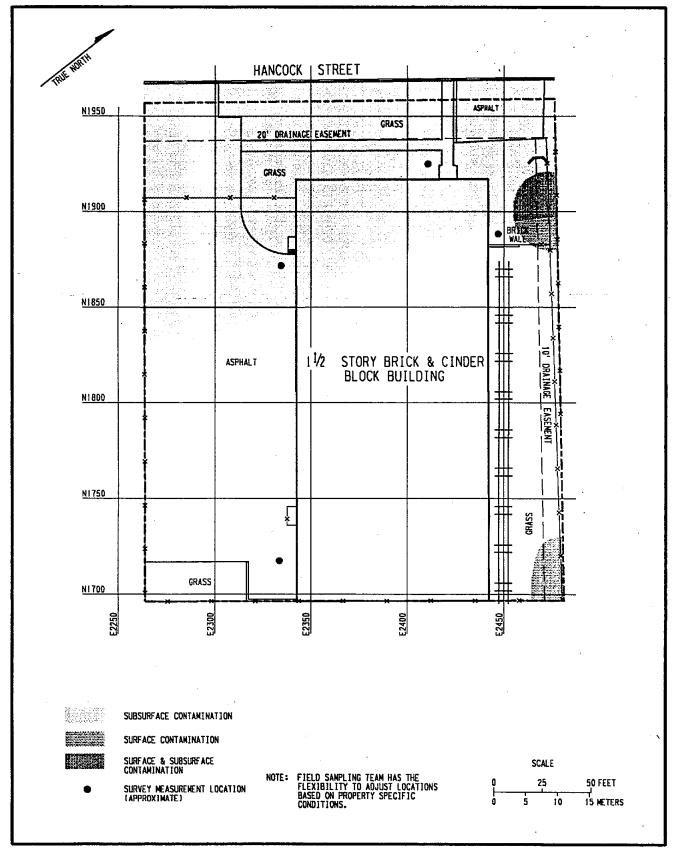




Figure 2-9 Areas of Contamination at 80 Hancock Street



R43F007.DG 1/14/94

Figure 2-10 Areas of Contamination at 100 Hancock Street

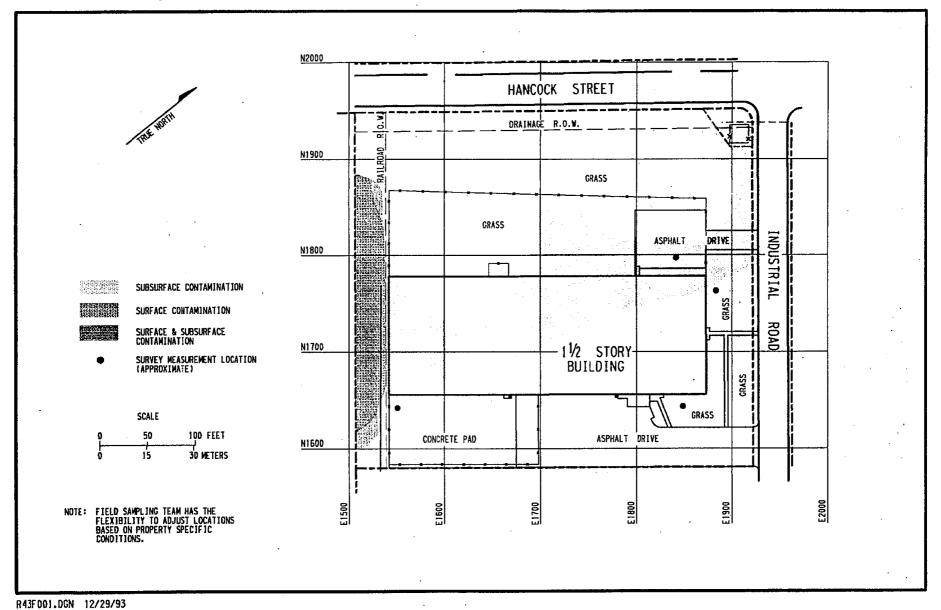
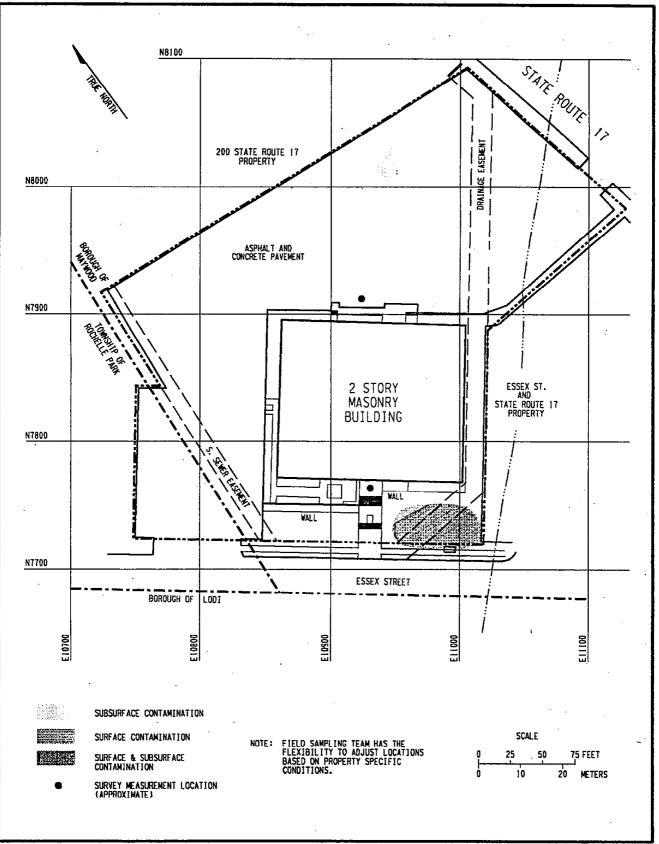


Figure 2-11 Areas of Contamination at 80 Industrial Road



R43F014.0GN 1/14/94

Figure 2-12 Areas of Contamination at 113 Essex Street

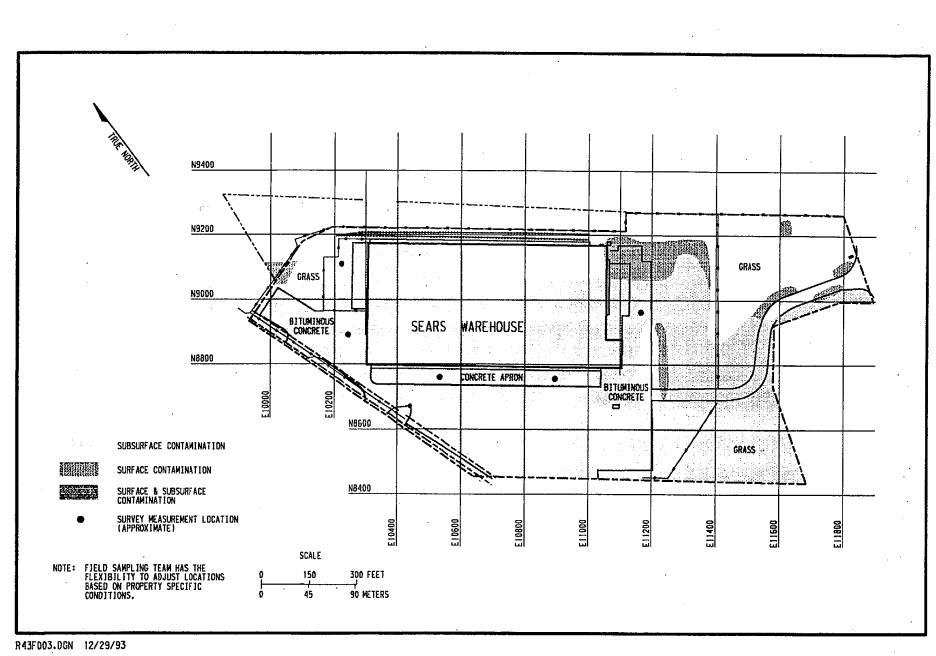


Figure 2-13 Areas of Contamination at the Sears Property

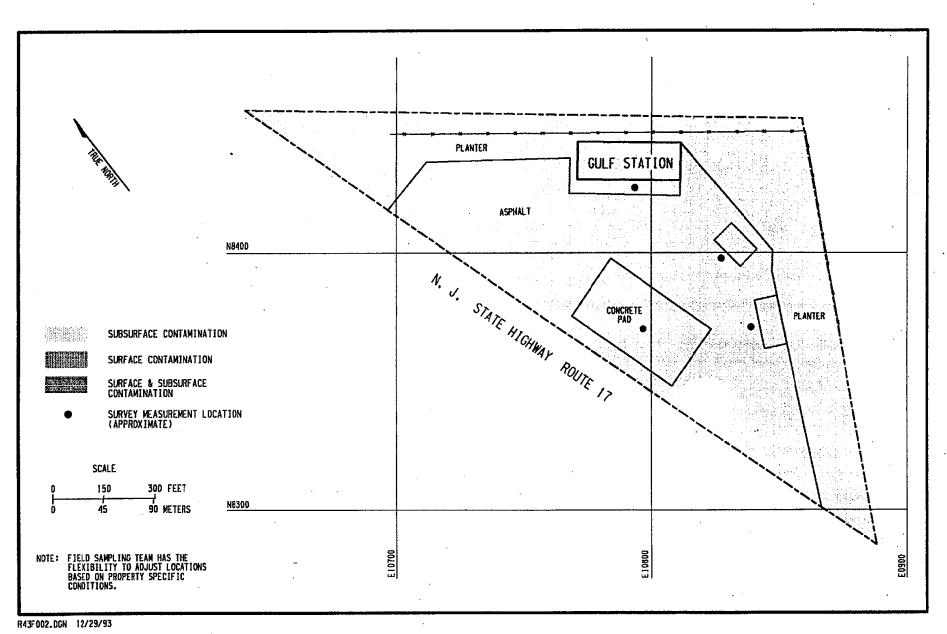
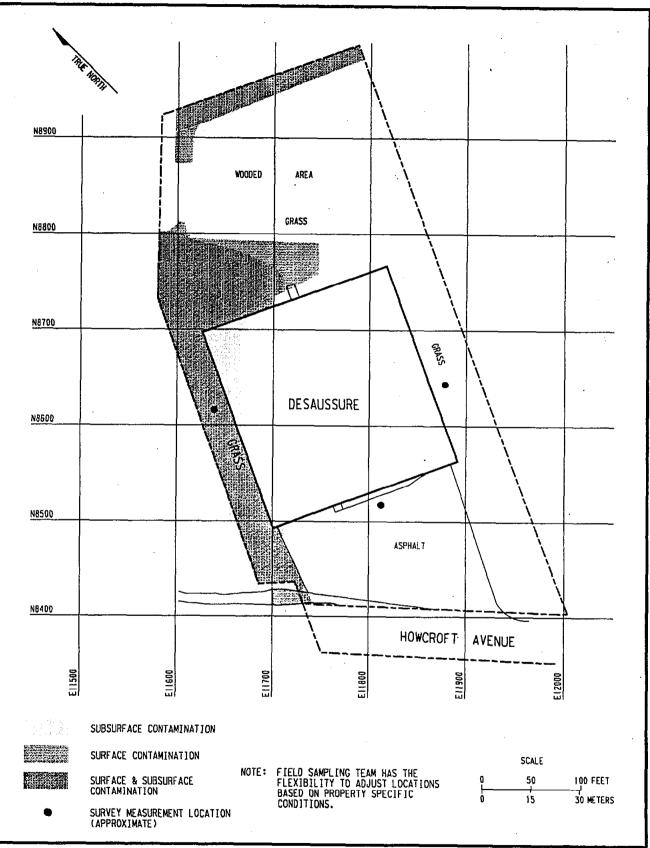
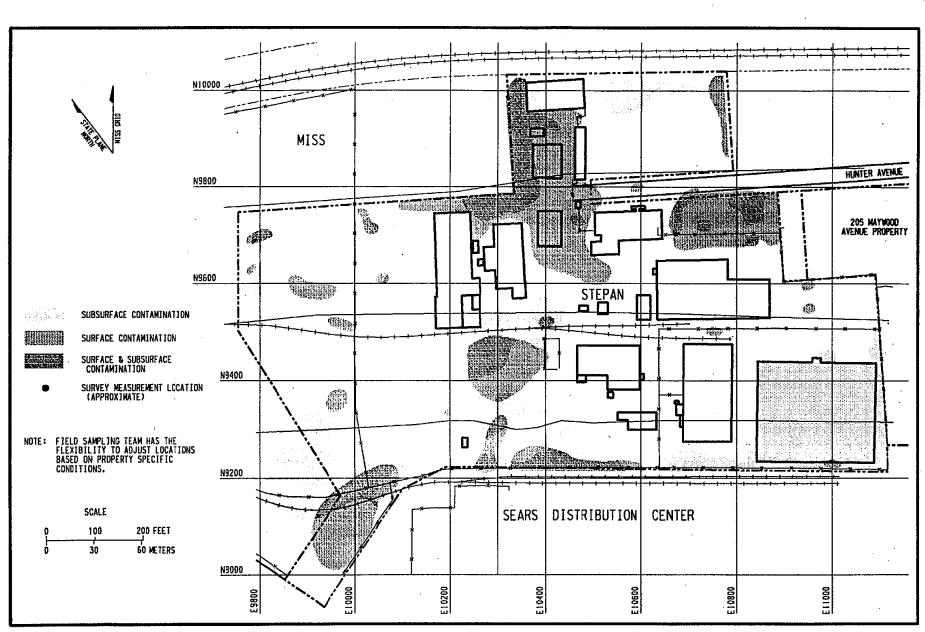


Figure 2-14 Areas of Contamination at the Gulf Station Property



R43F008.DGN 1/14/94

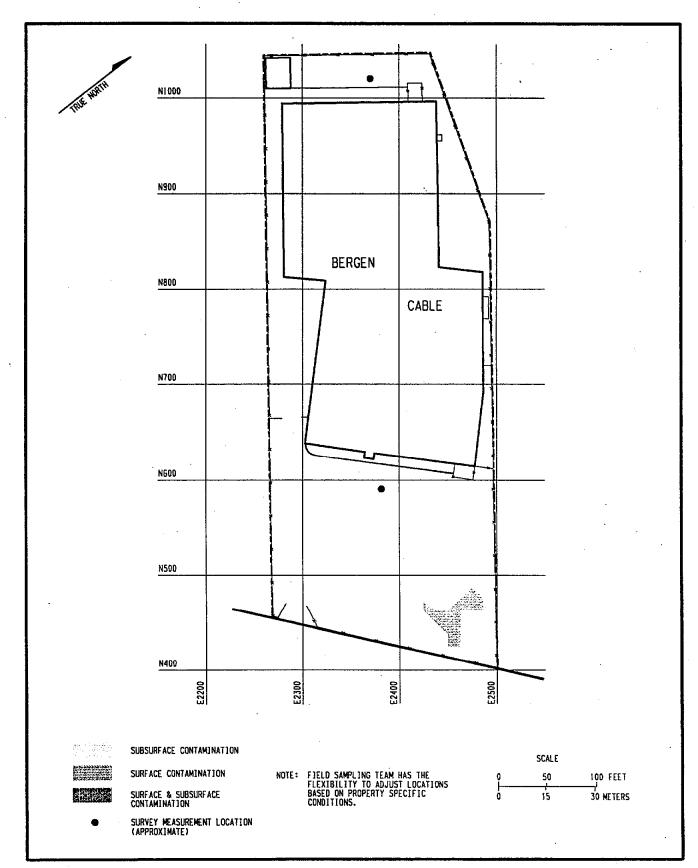
Figure 2-15 Areas of Contamination at the DeSaussure Property



R43F016.DGN 1/14/94

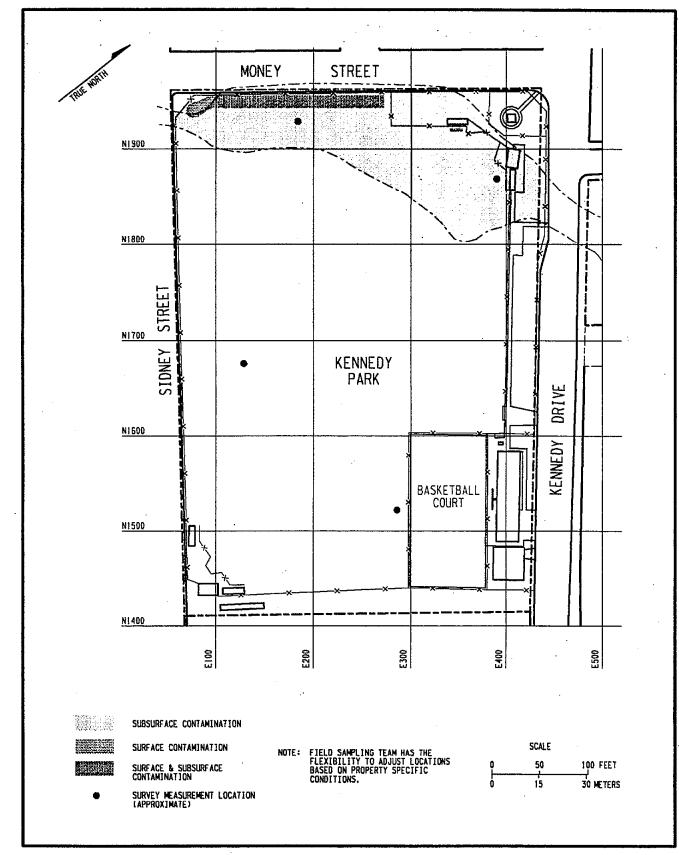
Figure 2-16 Areas of Contamination at the Stepan Property

٠.



R43F017.DGN 1/14/94

Figure 2-17 Area of Contamination at the Bergen Cable Property



R43F018.DGN 1/14/94

L

Figure 2-18 Areas of Contamination at Kennedy Park

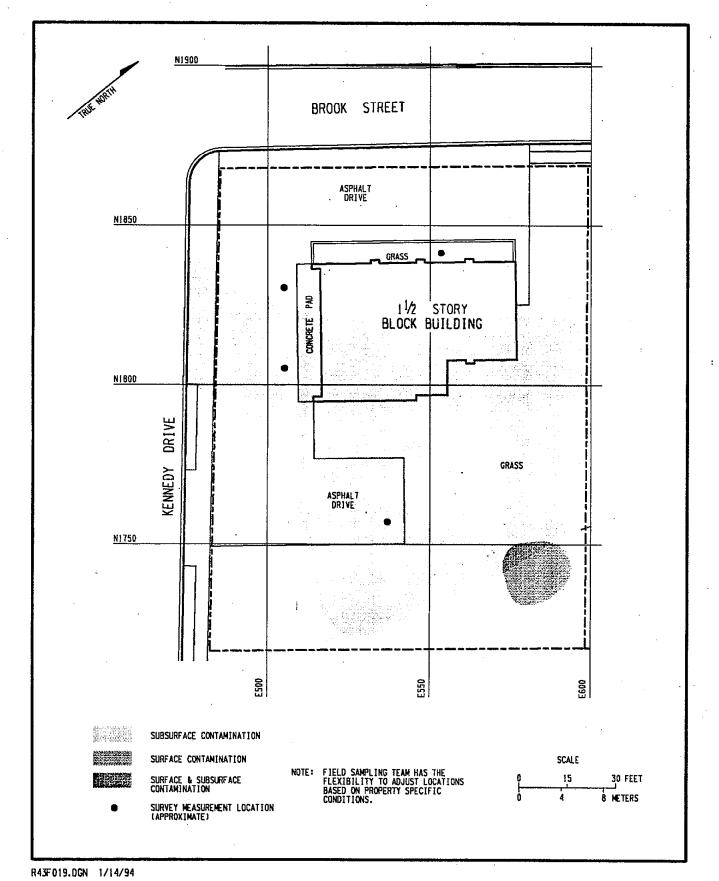


Figure 2-19 Areas of Contamination at Fire Station No. 2

Gamma exposure rate measurements will be taken as follows:

- The radiological support subcontractor (RSS), in coordination with appropriate BNI personnel, will determine the exact locations for the measurements, using the locations shown in Figures 2-1 through 2-19 as a guide.
- The RSS is responsible for verifying the operational status of the PIC and field instrumentation. (The PIC must be charged for 24 hours before being used in the field.) Response to a known reference source and background will be checked for all instruments prior to their use. The PIC background will be compared to the field instrument used and documented on a gamma exposure rate survey form (Figure 2-20).
- The RSS will determine the number of survey locations required to adequately survey an area. This is a judgement call, and is based on factors such as the size of the area, obstacles encountered, and contaminants known or suspected to be present. All decisions pertaining to the adequacy of surveys will be discussed with the TMA/Eberline Oak Ridge project office and BNI personnel. All such determinations will be thoroughly documented in the RSS manager's logbook.
- For indoor areas, all measurements will be performed 1 m (0.3 ft) above the floor surface.
- All exposure rate survey data will be recorded on a gamma exposure rate survey form (Figure 2-20).
- Survey locations will be recorded on survey maps (if available) or hand-drawn grid maps.

2.1.2 Objective 2: Determine Indoor Radon Concentrations

A screening level measurement for indoor radon concentrations will be performed at all 19 commercial properties using 4-in. activated charcoal absorption canisters (AC). ACs are

Form 3B.3

TMA/EBERLINE									
GAMMA-RAY	EXPOSURE	RATE	SURVEY						

Site:		·			Location:				
Date:			Surveyed By:						
					. <u> </u>				
PIC Serial No.:				Calibration Factor:			mR/hr/cpm		
INSTRUMENT	AND DETECTO	R							
Scaler Model:				ſ	Detector Model:				
Serial No.:					Serial No.:				
Grid Point	uR/hr	Grid Point	uR/hr	Grid Point	uR/hr	Grid Point	uR/hr		
			<u> </u>						
			. <u> </u>	· · · · · · · · · · · · · · · · · · ·					
					·				
					·				
							· · · · · · · · · · · · · · · · · · ·		

Background Off-Site:

Ł

L

ĩ

Count Time:

uR/hr

Figure 2-20 Gamma Exposure Rate Survey Form

passive devices that require no power to function and allow continual absorption and desorption of radon.

Before the deployment of any radon detectors, the radon measurement specialist will contact each property owner and request an appointment to install the detectors. In addition to requesting an appointment, the specialist will inform the property owner of the desired building conditions prior to and during the measurement event. The desired building conditions are:

- To the extent reasonable, the radon measurement should be made under closed-building conditions. All windows, outside vents, and external doors should be closed (except for normal entrance and exit). External doors should not be left open for more than a few minutes.
- Internal external air exchange systems (other than a furnace) such as high-volume attic and window fans should not be operating during measurements and for at least 12 hours before measurements are initiated.
- For the four-day AC measurements, closed-building conditions should be maintained 12 hours prior to the initiation of the measurement. (This is not a requirement for the AT measurements.)

NOTE: DOE has no control over building conditions before or during the radon testing. However, DOE will attempt to obtain agreement from the property owners to abide by the building test conditions listed above.

The number of canisters to be placed at each property will vary depending on the size of the building and the number of habitable, frequently used rooms in the building. The following criteria will be used to determine the number and locations of rooms to be tested:

• One testing device will be used for every 2,000 ft² of ground-floor area. For large open areas, one testing device will be used for every 5,000 ft². The minimum number of detectors to be placed at each property is shown in Table 2-1.

Table 2-1

Minimum Number of Detectors

Company	Building Size (ft ²)	Minimum Number of Detectors 12		
New Jersey Vehicle Inspection Station	23,000			
National Community Bank, Lodi	23,000	11		
Hunter Douglas	105,000	21		
Sunoco	800	2		
Federal Express	17,000	9		
Myron Manufacturing	105,000 and 18,000	19		
Joseph Muscarelle	6,000	3		
Sears Truck Repair Center	30,000	6		
Airco Medical	20,000	10		
Appleton Electric (Heather Hill)	23,000	12		
Flink Ink	41,000	9		
National Community Bank, Maywood	18,000	9		
Sears Distribution Center	320,000	64		
Gulf Station	800	2		
DeSaussure	40,000	8		
Stepan	53,000	11		
Bergen Cable	57,000	12		
J. F. Kennedy Park		2		
Fire Station No. 2	3,800	2		

Ľ

l

Ľ

L

- Additional testing devices will be placed in basement-level rooms; one device for every 2,000 ft² of floor area.
- Testing devices will be placed in lower-level rooms that have penetrations such as a pipe chase or floor vent to the soil underneath.
- Rooms will be selected to ensure that testing is performed as uniformly as possible throughout the building.

In addition, locations of testing devices will be indicated on a floor plan for each building to aid in the evaluation of analytical results.

Placement of the testing devices will be in accordance with the guidance listed below (EPA 1992 and NJDEP 1988):

- Canisters will be placed at least 2 ft (0.6 m) from the floor and at least 1 ft (0.3 m) from the ceiling. The testing device should be as close to the breathing zone as possible, approximately 5 ft (1.5 m) above the floor.
- Canisters will be placed in open areas where occupants actually perform work (i.e., not in a closet or cabinet).
- Canisters will not be placed near doors, heating ventilation units, fans, and other equipment or areas where drafts may influence test results.
- Canisters will be placed where it is unlikely that they will be tampered or interfered with, or disturbed.
- Canisters will not be placed near or on top of devices or equipment that emit excessive heat.
- If contamination extends beneath the building as shown in some of the figures (Figures 2-1 through 2-19), some of the canisters will be placed in the building

above the contaminated areas. The number of canisters placed above contaminated areas will be proportional to the contaminated area under the building. For example, if 20 percent of the building is above contaminated areas, then 20 percent of the canisters should be placed in these areas of the building.

Testing devices will be left in place for four days. (At the request of property owners, canisters may be left in place for seven days if field work would disrupt operations at the commercial property. However, a test period of four days is preferred.) At the end of that time, the canisters will be collected and delivered to Enviro Serv, Morristown, New Jersey, a laboratory certified by the State of New Jersey, for radon analysis. The analysis for radon will be performed in accordance with EPA 520 methods. The data will be evaluated to determine the exposure to occupants or workers at each property. Results of the testing program will be provided to each property owner, the NJDEPE case manager for the site, and the EPA remedial project manager.

Charcoal canisters will be placed according to the following procedure:

- Record all appropriate information on the canister identification label (shown in Figure 2-21) including the site name or client name, address, sampling location, start date, and start time immediately before the sampling period begins. A certification number showing that Bechtel is a certified radon measurement business will be displayed on each canister.
- Remove adhesive tape and canister lid. This will allow air and any radon gas (and daughter products) present in the air to diffuse into the canister where it will be absorbed by the activated charcoal.
- Place the canister, screen-side up, in the desired sampling location and note the location on a sketch of the room.
- Leave the canister in place and undisturbed for four days.

1

TMA/Eberline Radon Canister Identification Label

l

RC #	
Client Name	
Address	
City	State Zip
Sample Location	
Start Date	Start Time
Stop Date	Stop Time
9 Weight Out	9 Weight In
Rn-222 Air 🗍	Rn-222 Flux
Date Bal	ked

Figure 2-21 Radon Canister Label

- At the end of the sampling period, remove the canister, replace the lid, and seal the canister with adhesive tape to trap radon and daughter products.
- Record stop date and time on the canister identification label.
- Complete a field sample collection form (shown in Figure 2-22).
- Package the canister(s) for analysis along with the field sample collection form(s).
 (Note: Original field sample collection forms must accompany the canisters in each shipping container.) All canisters collected in a day will be delivered by field personnel to the laboratory at the end of the day.

2.1.3 Objective 3: Determine the Need for Followup Radon Measurements

Alpha track (AT) detectors will be placed in the same rooms where radon levels of 3 pCi/L or greater were determined by the charcoal canister measurements. In addition, AT detectors will be placed in rooms adjacent to rooms with elevated radon levels. Placement of the AT detectors will be based on the same criteria as those used for the charcoal canisters (Section 2.1.2). AT detectors consist of a small piece of film or plastic enclosed in a container with a filter-covered opening that excludes radon decay products. AT detectors are passive devices that require no power to function and measure the average radon concentration over the exposure period.

The AT detectors will be left in place for three months. At the end of that time, they will be collected and packaged for shipment to Landauer, Inc., Glenwood, Illinois, for analysis. The data will be used to determine whether remedial action is required to reduce radon levels. Results of the tests will be provided to the property owner, the NJDEPE case manager, and the EPA remedial project manager.

2.2 FIELD NOTES AND DOCUMENTATION

Field sampling and measurement information is documented daily on appropriate forms and in a TMA/E field sampling log. Samplers record sampling locations, sample

			FIE	LD SAMPL SITE AC		SAMPLES			P.	age	of
Site WBS	1	Site Name	l l		T I	ort (Job) #-		Sampler(s)			Remarks
Sample 1D	Sample Type	Sample Time	Date of Sample	Preserved Vith	Purpose (2)	Depth cm [] ft []		Analys Requir	ed .	•	ronar ka
Sample Grid Point	(1)					<u></u>		<u> </u>			
											· · ·
			<u> </u>					<u></u>			·······
					-						
	-		1					·····•			
				· · · · · · · · · · · · · · · · · · ·							
······································		<u> </u>					· · · · ·		•		
	·										
SAMPLE TYPE (1) Purpose (2) Surface Soil SS Rad Character RC Blas Soil BS Verification VR Profile Soil PS Quality Control QC		CHAIN OF CUSTODY					т		Recorded By		
		ntrol QC		REASON RELNQ BY		REC'D BY		DATE T	TIME	-4	No. of Samples in this
diment Silt SD Hot Spot ner OR Resample metation VE Backgrou	HS RS nd BG										box
getation VE Backgrou bund Water GW Routine rface Water SW Special	RT SP										Total No. of samples the this shipment
his package conforms to t mitations specified in 49 cepted radioactive materi	CFR 173.42	1 for									Total No. of Boxes in this shipment

Figure 2-22 Field Sample Collection Form

35

e. .

identification numbers, depth of sample, type of sample, analysis required, data collected, and name of sampler. Examples of this documentation are included in the quality assurance project plan (BNI 1992b).

Field sampling team members will be responsible for maintaining and documenting appropriate chain-of-custody procedures. These procedures are also described in the quality assurance project plan.

All field notes, chain-of-custody records, drawings, and files created during field activities will be forwarded to the BNI Oak Ridge office and entered into the project document control center. The document control center will retain the records in a computerized database system until the end of FUSRAP, at which time the records will be transferred to DOE.

Sample analysis results returned from the radiological laboratories will also be submitted through the project document control center. The document control center will retain the originals and submit copies of the data to the appropriate environmental specialist for verification and evaluation.

Data verification activities conducted by the environmental specialist are described in the quality assurance project plan. These activities include checking data completeness and QC/QA sample results. When these checks are complete and the validity of the results is verified, data are released for evaluation and use.

3.0 QUALITY CONTROL

The purpose of the quality assurance/quality control (QA/QC) program is to ensure that the data gathered are scientifically sound and of known precision. QA/QC requirements are described in detail in the quality assurance project plan (BNI 1992b). Additional QA/QC requirements are delineated in *Indoor Radon and Radon Decay Product Measurement Device Protocols* (EPA 1992). EPA protocol calls for the use of field controls (blanks) and duplicate (collocated) detectors. Field control detectors will consist of a minimum of 5 percent of the devices that are deployed or 25 devices, whichever is smaller. Field control detectors will be kept sealed and in a low-radon environment. Duplicate radon measurements (collocated) will be side-by-side measurements made in at least 10 percent of the total number of measurement locations, or at 50 locations, whichever is smaller. A duplicate PIC measurement will be made every 20 measurements.

QA/QC activities for radiological field measurements and sampling procedures are described in the procedures manual used by TMA/E personnel, including procedures on instrument response checks, calibration confirmation, duplicate sampling/surveys, and data review required to measure field and laboratory performance (TMA/E 1989).

REFERENCES

Bechtel National, Inc. (BNI), 1985a. Ballod Characterization Report (June).

BNI, 1985b. Radiological Survey Report for the Scanel Property, Maywood, New Jersey (September).

BNI, 1986a. Radiological Characterization Report for the New Jersey Route 17 in Rochelle Park, New Jersey (December).

BNI, 1986b. Radiological Characterization Report for the New York Susquehanna and Western Railroad Property in the Vicinity of the Maywood Interim Storage Site (November).

BNI, 1987a. Characterization Report for the New Jersey Vehicle Inspection Station Property, Lodi, New Jersey, DOE/OR/20722-153, Oak Ridge, Tenn. (June).

BNI, 1987b. Radiological and Limited Chemical Characterization Report for the Hunter Douglas Property, Maywood, New Jersey, DOE/OR/20722-152, Oak Ridge, Tenn. (June).

BNI, 1987c. Radiological and Limited Chemical Characterization Report for the Sunoco Station Property, Maywood, New Jersey, DOE/OR/20722-155, Oak Ridge, Tenn. (July).

BNI, 1987d. Radiological Characterization Report for the Federal Express Property, Maywood, New Jersey, DOE/OR/20722-154, Oak Ridge, Tenn. (July).

BNI, 1987e. Characterization Report for the Sears Property, Maywood, New Jersey, DOE/OR/20722-140, Oak Ridge, Tenn. (May).

BNI, 1987f. Characterization Report for the Maywood Interim Storage Site, Maywood, New Jersey, DOE/OR/20722-139, Oak Ridge, Tenn. (June).

BNI, 1989a. Radiological Characterization Report for the Commercial Property at 160 and 174 Essex Street (National Community Bank), Lodi, New Jersey, DOE/OR/20722-251, Oak Ridge, Tenn. (September).

BNI, 1989b. Radiological Characterization Report for the Commercial Property at 80 Hancock Street (Airco), Lodi, New Jersey, DOE/OR/20722-253, Oak Ridge, Tenn. (September).

BNI, 1989c. Radiological Characterization Report for the Commercial Property at 100 Hancock Street, Lodi, New Jersey, DOE/OR/20722-254, Oak Ridge, Tenn. (September).

BNI, 1989d. Radiological Characterization Report for the Commercial Property at 80 Industrial Road (Flint Ink Corporation), Lodi, New Jersey, DOE/OR/20722-252, Oak Ridge, Tenn. (September).

BNI, 1989e. Radiological Characterization Report for the Gulf Station Property, Maywood, New Jersey, DOE/OR/20722-156, Oak Ridge, Tenn. (September).

BNI, 1989f. Radiological Characterization Report for the DeSaussure Property, Maywood, New Jersey, DOE/OR/20722-157, Oak Ridge, Tenn. (September).

BNI, 1989g. Radiological Characterization Report for the J. F. Kennedy Municipal Park, Lodi, New Jersey, DOE/OR/20722-255, Oak Ridge, Tenn. (September).

BNI, 1989h. Radiological Characterization Report for the Municipal Property at Lodi Fire Station No. 2 (Kennedy Drive, Lodi, New Jersey, DOE/OR/20722-249, Oak Ridge, Tenn. (September).

BNI, 1989i. Maywood Interim Storage Site Annual Site Environmental Report, Calendar Year 1988, DOE/OR/20722-216, Oak Ridge, Tenn. (April).

l

BNI, 1989j. Radiological Characterization Report for the Municipal Property at Fireman's Memorial Park (Garibaldi Avenue), Lodi, New Jersey, DOE/OR/20722-250, Oak Ridge, Tenn. (September).

BNI, 1989k. Radiological Characterization Report for the Commercial Property at 72 Sidney Street, Lodi, New Jersey DOE/OR/20722-245, Oak Ridge, Tenn. (September).

BNI, 19891. Radiological Characterization Report for the Property at Interstate 80 (Eastbound Right-of-Way), Lodi, New Jersey, DOE/OR/20722-178, Oak Ridge, Tenn. (September).

BNI, 1992a. Remedial Investigation Report for the Maywood Site, Maywood, New Jersey, DOE/OR/21949-337, Oak Ridge, Tenn. (December).

BNI, 1992b. Quality Assurance Program Plan for the Formerly Utilized Sites Remedial Action Program (FUSRAP), Rev. 2, March 11, 1992.

Environmental Protection Agency (EPA), 1992. Indoor Radon and Radon Decay Product Measurement Device Protocols, EPA/402/R-92/004, Washington, D.C. (July).

Kannard, J., 1987. Letter from J. Kannard, Bechtel National, Inc., to S.W. Ahrends, Department of Energy, Technical Services Division, "Radiological Characterization Report for Bergen Cable in Lodi, New Jersey," February 23, 1987.

New Jersey Department of Environmental Protection, 1988. Guidelines for Testing for Radon in Non-Residential Buildings, Bureau of Environmental Radiation, Division of Environmental Quality (October).

New Jersey Administrative Code (N.J.A.C.), Subchapter 27, 1990. Certification of Radon Testers and Mitigators, Bureau of Environmental Radiation, Division of Environmental Quality (November 19).

TMA/Eberline (TMA/E), 1989. Health Physics Operational Procedures Manual.

138_0057 (01/19/94)