Formerly Utilized Sites Remedial Action Program (FUSRAP)

# ADMINISTRATIVE RECORD

for Maywood, New Jersey



U.S. Department of Energy

147043

ORNL/RASA-96/4



# OAK RIDGE NATIONAL LABORATORY

Results of the Independent Radiological Verification Survey at 108 Avenue E, Lodi, New Jersey (LJ084V)

. ...

857 1.

R. E. Rodriguez C. A. Johnson

MANAGED AND OPERATED BY LOCKHEED MARTIN ENERGY RESEARCH CORPORATION FOR THE UNITED STATES DEPARTMENT OF ENERGY

ORNL-27 (3-96)

# 147043

#### ORNL/RASA-96/4

#### HEALTH SCIENCES RESEARCH DIVISION Environmental Restoration and Waste Management Non-Defense Programs (Activity No. EX 20 20 01 0; ADS1310AA)

## Results of the Independent Radiological Verification Survey at 108 Avenue E, Lodi, New Jersey (LJ084V)

R. E. Rodriguez and C. A. Johnson

Date issued —September 1996

#### Investigation Team

R. D. Foley—Measurement Applications and Development Manager M. E. Murray—FUSRAP Project Director R. E. Rodriguez—Survey Team Leader

## Survey Team Members

R. C. Gosslee R. E. Rodriguez

Work performed by the Measurement Applications and Development Group Prepared by the OAK RIDGE NATIONAL LABORATORY Oak Ridge, Tennessee 37831-6285 managed by LOCKHEED MARTIN ENERGY RESEARCH CORP. for the U. S. DEPARTMENT OF ENERGY under contract DE-AC05-96OR22464

# CONTENTS

LIST OF FIGURES	v
LIST OF TABLES	v
ACKNOWLEDGMENTS	vii
ABSTRACT	ix
INTRODUCTION	1
SCOPE OF THE SURVEY	2
VERIFICATION SURVEY AND ANALYSIS	3
CONCLUSIONS	3
REFERENCES	4

## LIST OF FIGURES

1	Diagram showing the general location of vicinity properties in Lodi, New Jersey relative to the Maywood Interim Storage	
	Site (MISS)	5
2	Diagram showing gamma measurements and soil sampling locations at 108 Ave. E, Lodi, New Jersey	6

## LIST OF TABLES

1	Applicable guidelines for protection against radiation	7
2	Background radiation levels and concentrations of selected radionuclides in soil in the northern New Jersey area	8
3	Concentrations of radionuclides in soil at 108 Avenue E., Lodi, New Jersey	9

v

#### ACKNOWLEDGMENTS

This project was sponsored by the Office of Environmental Restoration, U. S. Department of Energy, under contract DE-AC05-84OR21400 with Lockheed Martin Energy Systems, Inc. The authors wish to acknowledge the contributions of D. A. Roberts and D. A. Rose of the Measurement Applications and Development Group for participation in the sample preparation and analyses and reporting of data for this survey, and of M. S. Uziel for the graphics in this report. The surveying assistance of R. C. Gosslee is also gratefully acknowledged.

#### ABSTRACT

Thorium ores were processed by the Maywood Chemical Works until the property was sold to Stepan Chemical Company in 1959. Wastes were stored at what is now called the Maywood Interim Storage Site (MISS), owned by the U. S. Department of Energy (DOE). Because of the migration of residuals off site into the surrounding areas, the Stepan property and several vicinity properties were designated for remedial action under the 1984 Energy and Water Development Appropriations Act.

The DOE conducted radiological surveys of these sites to evaluate current radiological conditions as part of the Formerly Utilized Sites Remedial Action Program (FUSRAP). In 1988, radiological surveys of some private residential properties on Avenue E in Lodi, New Jersey were conducted by members of an ORNL radiological survey team. Results of this survey indicated radiological contamination in excess of the DOE criteria for surface contamination at this vicinity property (108 Avenue E), and it was recommended for remediation.

In the fall of 1995, a verification survey of this vicinity property was conducted by ORNL, the independent verification contractor for this effort, in conjunction with decontamination operations conducted under the supervision of Bechtel National Incorporated. The verification survey included complete surface gamma scans of the grounds and the collection of soil samples for radionuclide analysis. This report describes the radiological verification survey of this residential property.

Based on the remedial action and verification survey data reported in this document, all radiological measurements fall below the limits prescribed by DOE radiological guidelines established for this site, and the property at 108 Avenue E, Lodi, New Jersey successfully meets the DOE radiological guidelines for unrestricted use.

## Results of the Independent Radiological Verification Survey at 108 Avenue E, Lodi, New Jersey (LJ084V)\*

#### INTRODUCTION

Thorium ores were processed by the Maywood Chemical Works (MCW)<sup>1</sup>, Maywood, New Jersey, between 1916 and 1959. The MCW ceased thorium processing in 1959 and the 30-acre property was sold that same year to Stepan Chemical Company. During the early years of operation, MCW stored wastes and residues in low-lying areas west of the processing facilities, now called the Maywood Interim Storage Site (MISS). Subsequently, residuals containing radioactive materials migrated off-site to the surrounding area, and the Stepan property and several vicinity properties at this and other sites were designated by Congress for remedial action as a result of the 1984 Energy and Water Development Appropriations Act.

The waste produced by the thorium extraction process was a sand-like material containing residual amounts of thorium and its decay products, with smaller quantities of uranium and its decay products. Because some of the wastes had been carried downstream by Lodi Brook, and some area residents had also used the sand-like wastes as mulch in their yards, the properties in the vicinity of the MCW were included as a decontamination research and development project under the Department of Energy (DOE) Formerly Utilized Sites Remedial Action Program (FUSRAP).

The location of Lodi, New Jersey, relative to the Stepan property and the DOEowned Maywood Interim Storage Site is shown in Fig. 1.

At the request of the DOE, the Measurement Applications and Development (MAD) Group from Oak Ridge National Laboratory (ORNL) conducted investigative radiological surveys of properties surrounding the former processing plant. In May 1988, a radiological survey was conducted on the private, residential property at 108 Avenue E., Lodi, New Jersey by the MAD Group at ORNL.<sup>2</sup>

The survey consisted of a complete gamma scan of the entire property outdoors and the collection of systematic and biased soil samples. The survey report, published in 1989, concluded that areas of elevated gamma were scattered about the front, back, and side yards, and soil analysis from these areas indicated that the property contained residual radioactive material primarily from the <sup>232</sup>Th decay chain.<sup>2</sup> Additionally, both the concentration and extent of <sup>232</sup>Th found on the property were in excess of the applicable DOE criteria, and the property was scheduled for remedial action.

<sup>\*</sup>The survey was performed by members of the Measurement Applications and Development Group of the Health Sciences Research Division of Oak Ridge National Laboratory under DOE contract DE-AC05-84OR21400.

Decontamination of the facility to current guidelines was conducted by subcontractor personnel in conjunction with the verification survey in the fall of 1995 under the direction of Bechtel National Incorporated (BNI), the project management contractor for FUSRAP. Thermo NUtech was the radiological support subcontractor.

The independent radiological verification survey detailed in this report was performed in November 1995 under the FUSRAP program by members of the Measurement Applications and Development Group at ORNL, the independent verification contractor for this property. The DOE's policy to assign an independent verification contractor ensures the effectiveness of remedial actions performed within FUSRAP and confirms the site's compliance with DOE guidelines.

This report describes the radiological verification survey of the residential property at 108 Avenue E, Lodi, New Jersey, conducted by ORNL at the request of the DOE's Office of Environmental Restoration. The property, a single family dwelling with concrete walks and asphalt driveway and an unattached metal shed in the back yard, was marked in 25-ft grids for the survey. A field survey drawing of the property is shown in Fig. 2.

#### SCOPE OF THE SURVEY

#### **Objectives**

The objective of the verification activities was to confirm (1) that available documentation adequately and accurately describes the post-remedial action of the facility that is to be verified, and (2) that the remedial action reduced contamination levels to within authorized limits. Applicable DOE residual radioactivity guidelines for protection of the general public are summarized in Table 1. Typical background radiation levels for the New Jersey area are presented in Table 2.

#### Survey Methods

A comprehensive description of the survey methods and instrumentation used in this survey is given in Procedures Manual for the ORNL Radiological Survey Activities (RASA) Program, ORNL/TM-8600 (April 1987), and Measurement Applications and Development Group Guidelines, ORNL-6782 (January 1995).<sup>3,4</sup>

The radiological verification survey of this property included: (1) a complete surface gamma scan of the grounds and (2) the collection of surface soil samples for analysis.

Gamma radiation levels were determined using a portable sodium iodide (NaI) gamma scintillation detector connected to a Victoreen ratemeter. Measurements were recorded in counts per minute (cpm) and converted to microroentgen per hour ( $\mu$ R/h).

Confirmatory surface (0-15 cm, or 0 to 6 in) soil samples were collected at various locations over the property. Samples taken where elevated gamma levels were found are referred to as biased samples and labeled VB1 through VB5. One systematic sample (VS1) was taken. Systematic samples are taken irrespective of gamma exposure rates. Locations of the samples are shown in Fig. 2, and results of the radionuclide analysis are shown in Table 3.

Tables 1 and 2 summarizing current guidelines for sites included within FUSRAP and typical background radiation levels for the New Jersey area, provide comparison with the survey results presented in this section. Gamma measurements presented in this report are gross readings; background radiation levels have not been subtracted. Similarly, background concentrations have not been subtracted from radionuclide concentrations in soil.

#### VERIFICATION SURVEY AND ANALYSIS

Applicable DOE guidelines and typical background radiation levels for the northern New Jersey area are presented in Tables 1 and 2. These data are provided for comparison with the survey results presented in this section. All measurements presented in this report are gross readings; background radiation levels have not been subtracted. Similarly, background concentrations have not been subtracted from radionuclide concentrations in soil samples.

#### Gamma Exposure Rates

Gamma measurements generally ranged from 7 to 13  $\mu$ R/h at surface contact over the property as shown on Fig. 2. These measurements are comparable to the natural background levels for this area. Measurements of up to 15 and 18  $\mu$ R/h were recorded in two small excavated areas, where two biased soil samples were taken to analyze for radionuclide concentrations.

#### Soil samples

Surface soil samples were collected from the front and back yards of the property, including biased samples taken from or near the remediated areas scattered about the property. All samples were analyzed for radium (<sup>226</sup>Ra), thorium (<sup>232</sup>Th), and uranium (<sup>238</sup>U).

Results of the soil analyses are in picocuries per gram (pCi/g) and are shown in Table 3. Radionuclide concentrations of  $^{226}$ Ra in both systematic and biased samples ranged from 0.61 to 1.2 pCi/g. Concentrations of  $^{232}$ Th in systematic and biased samples ranged from 0.90 to 5.3 pCi/g. When background is subtracted, these values are all below the DOE guideline for these radionuclides in soil, which is 5 pCi/g above background averaged over 100 m<sup>2</sup> for surface and subsurface soil in this area.<sup>5</sup>

Concentrations of <sup>238</sup>U in soil ranged from 0.93 to 5.3 pCi/g in both systematic and biased samples. These values are well below the site specific guidelines of 100 pCi/g for total uranium ( 50 pCi/g for <sup>238</sup>U) averaged over 100 m<sup>2</sup> for uranium in soil (Table 1).<sup>6</sup>

#### CONCLUSIONS

Prior to remedial efforts, thorium residuals exceeding guidelines were found in scattered small areas outdoors on the property at 108 Avenue E, Lodi, New Jersey. Decontamination of these areas was performed by subcontractors under the direction of BNI.

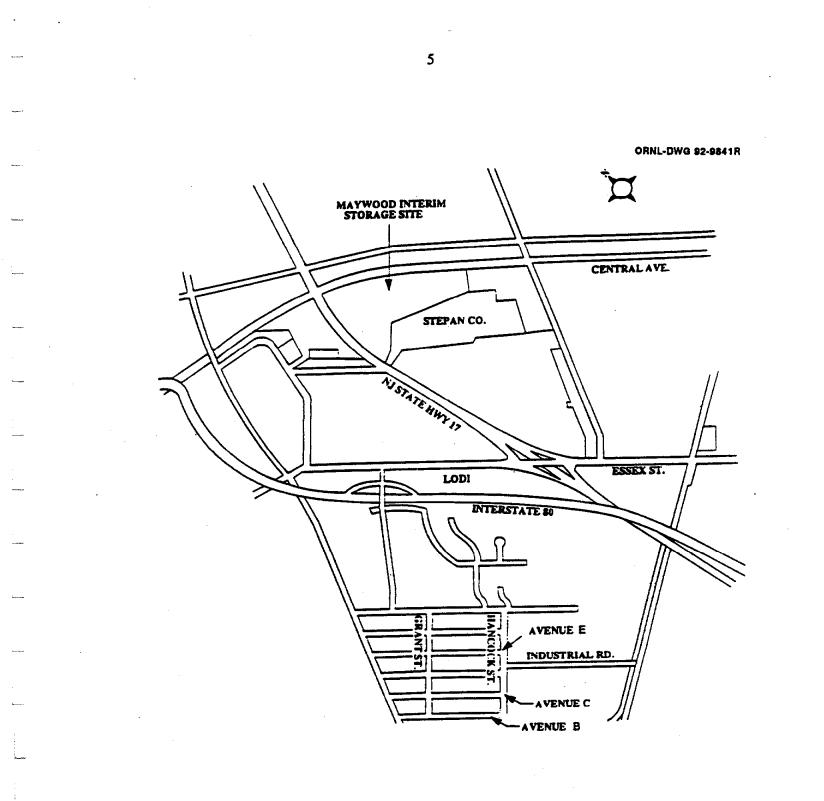
The remediated areas on the grounds of the property were thoroughly investigated for radionuclide residues. The results of soil radionuclide analysis for <sup>238</sup>U, <sup>226</sup>Ra, and <sup>232</sup>Th (Table 3) indicate that all soil concentration measurements are within the limits prescribed by DOE radiological guidelines. Gamma exposure rates were below guideline levels and comparable to the average background values for the area.

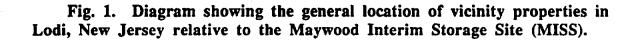
Results of the independent radiological verification survey of this property by ORNL confirm that residual radionuclide contaminations have been remediated to levels below DOE guidelines for FUSRAP sites.

Based on the results of the post remedial action data (*Post-Remedial Action Report* for the Maywood Site Vicinity Properties at 79 Avenue B, 90 Avenue C, 108 Avenue E, 112 Avenue E, and 113 Avenue E, Maywood, New Jersey, DOE/OR/21949-405, Bechtel National, Inc., September 1996) and confirmed by the verification survey data, all radiological measurements fall below the limits prescribed by DOE radiological guidelines established for this site, and the property at 108 Avenue E successfully meets the DOE remedial action objectives.

#### REFERENCES

- 1. L. W. Cole, J. Berger, P. Cotten, R. Gosslee, L. Sowell, and C. Weaver, Radiological Assessment of Ballod Associates Property (Stepan Chemical Company), Maywood, New Jersey, Oak Ridge Associated Universities, Oak Ridge, Tenn., July 30, 1981.
- R. D. Foley, L. M. Floyd, Results of the Radiological Survey at 108 Avenue E., Lodi, New Jersey (LJ084), ORNL/RASA-88/72, Martin Marietta Energy Systems, Inc., Oak Ridge Natl. Lab., June 1989.
- 3. T. E. Myrick, B. A. Berven, W. D. Cottrell, W. A. Goldsmith, and F. F. Haywood, *Procedures Manual for the ORNL Radiological Survey Activities* (RASA) Program, ORNL/TM-8600, Martin Marietta Energy Systems, Inc., Oak Ridge Natl. Lab., April 1987.
- 4. Oak Ridge National Laboratory, Health Sciences Research Division, Measurement Applications and Development Group Guidelines, ORNL-6782, Martin Marietta Energy Systems, Inc., January 1995.
- 5. Memo, W. J. Muszynski, P.E., Acting Regional Administrator, U.S. EPA, Region II, New York, NY, March 25, 1994; and Correspondence, J. La Grone, Manager, Oak Ridge Operations, U.S. DOE, April 13, 1994.
- Memo, J. W. Wagoner II, Director, Division of Off-Site Programs, Office of Eastern Area Programs, Office of Environmental Restoration, U.S. DOE, to L.K. Price, Director, Former Sites Restoration Division, Oak Ridge Field Office, U.S. DOE, April 25, 1994.





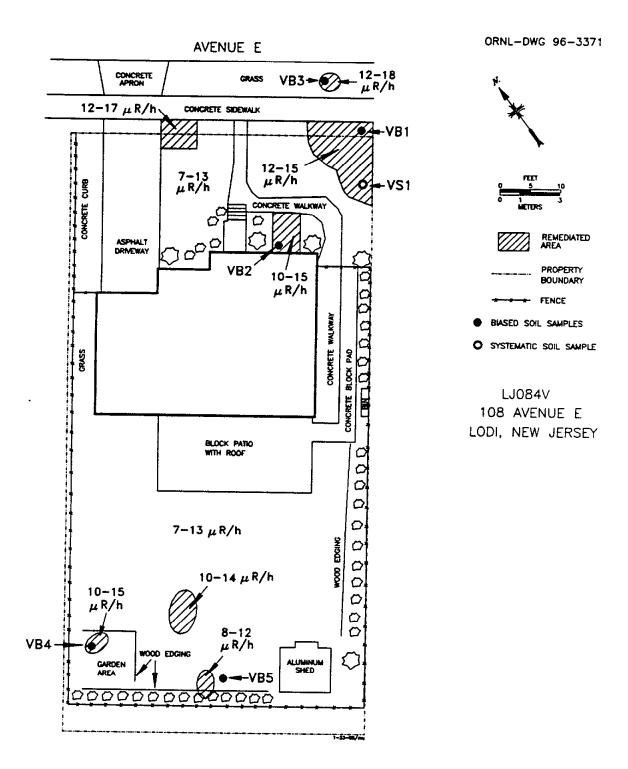


Fig. 2. Diagram showing gamma measurements and soil sampling locations at 108 Ave. E, Lodi, New Jersey.

6

Mode of exposure	Exposure conditions	Guideline value
Gamma radiation	Indoor gamma radiation level (above background)	20 μR/h <sup>a</sup>
Radionuclide con- centrations in soil (generic)	Maximum permissible con- centration of the following radionuclides in soil above background levels, averaged over a 100-m <sup>2</sup> area <sup>226</sup> Ra <sup>232</sup> Th <sup>230</sup> Th	5 pCi/g averaged over the first 15 cm of soil below the surface; 15 pCi/g when averaged over 15-cm-thick soil layers over 15 cm below the surface b,c
Derived concentrations	Total uranium	100 pCi/g <sup>d</sup>
Guideline for non- homogeneous con- tamination (used in addition to the 100-m <sup>2</sup> guideline)*	Applicable to locations with an area $\leq 25 \text{ m}^2$ . with signifi- cantly elevated concentrations of radionuclides ("hot spots")	$G_A = G_i(100/A)^{1/2}$ , where $G_A$ = guideline for "hot spot" of area (A) $G_i$ = guideline averaged over a 100-m <sup>2</sup> area

 
 Table 1. Applicable guidelines for protection against radiation (Limits for uncontrolled areas)

<sup>a</sup>The 20  $\mu$ R/h shall comply with the basic dose limit (100 mrem/yr) when an appropriate-use scenario is considered.

<sup>b</sup>For residential properties in the Lodi, New Jersey, area, the guideline for <sup>232</sup>Th is 5 pCi/g for both surface and subsurface soil.<sup>5</sup>

•The concentration of any single radionuclide above normal background levels shall not exceed the concentration guidelines. If more than one radionuclide is present, the sum of the ratios of the measured soil concentrations of each radionuclide to its corresponding guideline shall not exceed unity.

<sup>d</sup>DOE guidelines for uranium are derived on a site-specific basis. Guidelines of 100 pCi/g have been applied at this FUSRAP site. Source: Memo, J. W. Wagoner II, U.S. DOE, Uranium Guideline for the Maywood, New Jersey Site, to L. K. Price, Oak Ridge Field Office, U.S. DOE, April 1994.<sup>6</sup>

\*DOE guidelines specify that every reasonable effort shall be made to identify and to remove any source that has a concentration exceeding 30 times the guideline value, irrespective of area. Adapted from *Revised Guidelines for Residual Radioactive Material at FUSRAP and Remote SFMP Sites*, April 1987.

Sources: Adapted from U.S. Department of Energy, Radiation Protection of the Public and the Environment, DOE Order 5400.5, April 1990, and U.S. Department of Energy, Guidelines for Residual Radioactive Material at Formerly Utilized Sites Remedial Action Program and Remote Surplus Facilities Management Program Sites, Rev. 2, March 1987; and U.S. Department of Energy Radiological Control Manual, DOE N 5480.6 (DOE/EH-256T), June 1992.

Radiation level or radionuclie concentration	
Range	Average
3-13ª	86
0.55-1.4	1.0
	1.0
0.46-1.4	1.0
	concent Range 3-13ª 0.55-1.4 0.53-1.5

Table 2. Background radiation levels and concentrations of selected radionuclides in soil in the northern New Jersey area

<sup>a</sup>Values obtained from 14 locations in the northern New Jersey, area. Source: T. E. Myrick, B. A. Berven, and F. F. Haywood, State Background Radiation Levels: Results of Measurements Taken During 1975-1979, ORNL/TM-7343, Martin Marietta Energy Systems, Inc., Oak Ridge Natl. Lab., November 1981.

<sup>b</sup>U. S. Department of Energy, Radiological Survey of the Middlesex Municipal Landfill, Middlesex, New Jersey, DOE/EV-0005/20, April 1980.

cValues obtained from 15 Locations in the northern New Jersey area. Source: T. E. Myrick, B. A. Berven, and F. F. Haywood, State Background Radiation Levels: Results of Measurements Taken During 1975-1979, ORNL/TM-7343, Martin Marietta Energy Systems, Inc., Oak Ridge Natl. Lab., November 1981.

Sample number <sup>2</sup>	Depth	Radionuclide concentration (pCi/g)b			
	(cm)	226Ra	232Th	238U	
		Systematic soi	l samplesc	1	
<b>VS</b> 1	0-15	0.80 ±0.09	1.3 ±0.1	1.7 ±0.4	
		Biased sample	esd		
VB1	0-15	1.1 ±0.1	3.7 ±0.2	5.1 ±0.7	
VB2	0-15	0.61 ±0.2	0.90±0.08	0.93±0.2	
VB3	0-15	0.86 ±0.2	2.4 ±0.2	2.4 ±0.4	
VB4	0-15	$1.2 \pm 0.06$	4.1 ±0.1	3.5 ±0.6	
VB5	0-15	1.1 ±0.1	5.3 ±0.2	5.3 ±0.7	

### Table 3. Concentrations of radionuclides in soil at 108 Avenue E, Lodi, New Jersey (LJ084V)

*a*Locations of soil samples are shown on Fig. 2. Radionuclide concentrations are gross values; background concentrations have not been subtracted.

bIndicated counting error is at the 95% confidence level ( $\pm 2\sigma$ ).

c Systematic samples are taken at locations irrespective of gamma exposure rates.

<sup>d</sup>Biased samples are taken from areas with elevated gamma exposure rates.

#### INTERNAL DISTRIBUTION

1. K. J. Brown 2. R. F. Carrier 3. R. D. Foley 4-5. C. A. Johnson 6. M. E. Murray 7. P. T. Owen 8-10. R. E. Rodriguez

11-16. MAD Records Center

- 17. R. E. Swaja
- 18. M. S. Uziel 19. J. K. Williams

- 20. Central Research Library
   21. Laboratory Records-RC
   22. ORNL Technical Library, Y-12

#### EXTERNAL DISTRIBUTION

- 23. W. L. Beck, Oak Ridge Associated Universities, E/ESD, 1299 Bethal Valley Rd., Oak Ridge, TN 37831
- 24. S. M. Cange, Site Manager, Former Sites Restoration Division, Oak Ridge Operations Office, U. S. Department of Energy, P.O. Box 2001, Oak Ridge, TN 37831-8723
- 25. James J. Fiore, Director, Office of Eastern Area Programs, Office of Environmental Restoration, EM-24, U.S. Department of Energy, 19901 Germantown Rd., Germantown, MD 20874-1290
- 26. Albert Johnson, Program Manager, Formerly Utilized Sites Remedial Action Program, EM-421, U.S. Department of Energy, Cloverleaf Building, 19901 Germantown Rd, Germantown, MD 20874-1290
- 27. FUSRAP Document Center, Science Applications International Corporation, P.O. Box 2501, 301 Laboratory Road, Oak Ridge, TN 37831
- 28. S. K Oldham, Former Sites Restoration Division, Oak Ridge Field Office. U.S. Department of Energy, P.O. Box 2001, Oak Ridge, TN 37831-8723
- 29. L. K. Price, Director, Former Sites Restoration Division, Oak Ridge Field Office, U.S. Department of Energy, P.O. Box 2001, Oak Ridge, TN 37831-8723
- 30. Jack Russell, Booz-Allen & Hamilton, Inc., 12850 Middlebrook Road, Suite 210, Germantown, MD 20874
- 31. A. G. Toddings, FUSRAP Project Administrator, Bechtel National, Inc., FUSRAP Department, Oak Ridge Corporate Center, 151 Lafayette Drive, P.O. Box 350, Oak Ridge, TN 37831-0350
- 32-36. W. Alexander Williams, Designation and Certification Manager, Division of Off-Site Programs, Office of Eastern Area Programs, Office of Environmental Restoration, EM-421, U.S. Department of Energy, 19901 Germantown Rd., Germantown, MD 20874-1290
- 37-38. Office of Scientific and Technical Information, U.S. Department of Energy, P.O. Box 62, Oak Ridge, TN 37831