**M-673** 

Formerly Utilized Sites Remedial Action Program (FUSRAP)

# ADMINISTRATIVE RECORD

for the Maywood Site, New Jersey



US Army Corps of Engineers.

138 TOAGAM00053



OAK RIDGE NATIONAL LABORATORY

MARTIN MARIETTA



3 4456 0328860 8 ORNL/RASA-87/37

# RESULTS OF THE RADIOLOGICAL SURVEY AT 30 LONG VALLEY ROAD, LODI, NEW JERSEY (LJ045)

W. D. Cottrell L. M. Floyd M. W. Francis J. O. Mynatt

÷

OPERATED BY MARTIN MARIETTA ENERGY SYSTEMS, INC. FOR THE UNITED STATES DEPARTMENT OF ENERGY

#### ORNL/RASA-87/37

#### HEALTH AND SAFETY RESEARCH DIVISION

Waste Management Research and Development Programs (Activity No. AH 10 05 00 0; NEAH001)

#### RESULTS OF THE RADIOLOGICAL SURVEY AT 30 LONG VALLEY ROAD, LODI, NEW JERSEY (LJ045)

W. D. Cottrell, L. M. Floyd, M. W. Francis, and J. O. Mynatt

Date Published - November 1989

#### Investigation Team

R. E. Swaja – Measurement Applications and Development Manager W. D. Cottrell – FUSRAP Project Director R. W. Doane<sup>\*</sup> – Field Survey Supervisor

Survey Team Members

A. C. Butler<sup>\*</sup>
K. S. Dickerson
B. S. Ellis<sup>\*</sup>
D. S. Foster
D. W. Greene C. A. Johnson
R. A. Mathis
C. A. Muhr
E. M. Pilz
W. H. Shinpaugh<sup>†</sup>
W. Winton

<sup>\*</sup>Former Employees of Martin Marietta Energy Systems, Inc. <sup>†</sup>Don Stone Associates

Work performed by the MEASUREMENT APPLICATIONS AND DEVELOPMENT GROUP

> Prepared by the OAK RIDGE NATIONAL LABORATORY Oak Ridge, Teanesson 37831-6285 operated by MARTIN MARIEITA ENERGY SYSTEMS, INC. for the U.S. DEPARTMENT OF ENERGY under contract DE-AC05-84OR21400



3 4456 O328860 8

## CONTENTS

LIST OF FIGURES	v
LIST OF TABLES	vii
ACKNOWLEDGMENTS	
ABSTRACT	
INTRODUCTION	
SURVEY METHODS	
SURVEY RESULTS	-
Surface Gamma Radiation Levels	2
Systematic and Biased Soil Samples Auger Hole Soil Samples and Gamma Logging	2
SIGNIFICANCE OF FINDINGS	
REFERENCES	

## LIST OF FIGURES

1	Gamma radiation levels (µR/h) measured on the surface at 30 Long Valley Road, Lodi, New Jersey (LJ045)	5
2	Diagram showing locations of soil samples taken at 30 Long Valley Road, Lodi, New Jersey (LJ045)	6
3	Gamma profile for auger hole 1 (LJ045A1) at 30 Long Valley Road, Lodi, New Jersey	7
4	Gamma profile for auger hole 2 (LJ045A2) at 30 Long Valley Road, Lodi, New Jersey	8
5	Gamma profile for auger hole 3 (LJ045A3) at 30 Long Valley Road, Lodi, New Jersey	9
6	Gamma profile for auger hole 4 (LJ045A4) at 30 Long Valley Road, Lodi, New Jersey	10
7	Gamma profile for auger hole 6 (LJ045A6) at 30 Long Valley Road, Lodi, New Jersey	11
8	Gamma profile for auger hole 7 (LJ045A7) at 30 Long Valley Road, Lodi, New Jersey	12
9	Gamma profile for auger hole 8 (LJ045A8) at 30 Long Valley Road, Lodi, New Jersey	13
10	Gamma profile for auger hole 9 (LJ045A9) at 30 Long Valley Road, Lodi, New Jersey	14

v

4

ļ

## LIST OF TABLES

1	Applicable guidelines for protection against radiation	15
2	Background radiation levels for the northern New Jersey area	15
3	Concentrations of radionuclides in soil at 30 Long Valley Road, Lodi, New Jersey (LJ045)	16

•

#### ACKNOWLEDGMENTS

Research for this project was sponsored by the Division of Facility and Site Decommissioning Projects, U.S. Department of Energy, under contract DE-AC05-84OR21400 with Martin Marietta Energy Systems, Inc. The authors wish to acknowledge the support of J. E. Baublitz, Acting Director, Office of Remedial Action and Waste Technology; J. J. Fiore, Director, Division of Facility and Site Decommissioning Projects; and members of their staffs. The authors also appreciate the contributions of J. L. Rich, S. W. Hawthorne, B. C. Littleton, and L. J. Jeffers of the Publications Division; M. S. Uziel of the Environmental Remediation Group; D. A. Roberts, and T. R. Stewart of the Measurement Applications and Development Group; A. C. Butler, R. W. Doane, and B. S. Ellis former employees of Martin Marietta Energy Systems, Inc.; and W. H. Shinpaugh of Don Stone Associates for participation in the collection, analyses, editing, and reporting of data for this survey.

Ą

### ABSTRACT

Maywood Chemical Works (MCW) of Maywood, New Jersey, generated process wastes and residues associated with the production and refining of thorium and thorium compounds from monazite ores from 1916 to 1956. MCW supplied rare earth metals and thorium compounds to the Atomic Energy Commission and various other government agencies from the late 1940s to the mid-1950s. Area residents used the sandlike waste from this thorium extraction process mixed with tea and coccoa leaves as mulch in their yards. Some of these contaminated wastes were also eroded from the site into Lodi Brook. At the request of the U.S. Department of Energy (DOE), a group from Oak Ridge National Laboratory conducts investigative radiological surveys of properties in the vicinity of MCW to determine whether a property is contaminated with radioactive residues, principally <sup>232</sup>Th, derived from the MCW site. The survey typically includes direct measurement of gamma radiation levels and soil sampling for radionuclide analyses. The survey of this site, 30 Long Valley Road, Lodi, New Jersey (LJ045), was conducted during 1985, 1986, and 1987.

Some radionuclide measurements were greater than typical background levels in the northern New Jersey area. However, results of the survey demonstrated no radionuclide concentrations in excess of the DOE Formerly Utilized Sites Remedial Action Program criteria.

## RESULTS OF THE RADIOLOGICAL SURVEY AT 30 LONG VALLEY ROAD, LODI, NEW JERSEY (LJ045)\*

#### INTRODUCTION

From 1916 to 1956, process wastes and residues associated with the production and refining of thorium and thorium compounds from monazite ores were generated by the Maywood Chemical Works (MCW), Maywood, New Jersey. During the latter part of this period, MCW supplied rare earth metals and thorium compounds to various government agencies. In the 1940s and 1950s, MCW produced thorium and lithium, under contract, for the Atomic Energy Commission (AEC). These activities ceased in 1956, and, approximately three years later, the 30-acre real estate was purchased by the Stepan Company. The property is located at 100 Hunter Avenue in a highly developed area in Maywood and Rochelle Park, Bergen County, New Jersey.

During the early years of operation, MCW stored wastes and residues in low-lying areas west of the processing facilities. In the early 1930s, these areas were separated from the rest of the property by the construction of New Jersey State Highway 17. The Stepan property, the interim storage facility, and several vicinity properties have been designated for remedial action by the U.S. Department of Energy (DOE).

The waste produced by the thorium extraction process was a sandlike material containing residual amounts of thorium and its decay products, with smaller quantities of uranium and its decay products. During the years 1928 and 1944 to 1946, area residents used these process wastes mixed with tea and cocoa leaves as mulch in their lawns and gardens. In addition, some of the contaminated wastes were apparently eroded from the site into Lodi Brook and carried downstream.

Lodi Brook is a small stream flowing south from Maywood with its headwaters near the Stepan waste storage site. Approximately 150 ft after passing under State Route 17, the stream has been diverted underground through concrete or steel culverts until it merges with the Saddle River in Lodi, New Jersey. Only a small section near Interstate 80 remains uncovered. From the 1940s to the 1970s when the stream was being diverted underground, its course was altered several times. Some of these changes resulted in the movement of contaminated soil to the surface of a few properties, where it is still in evidence. In other instances, the contaminated soil was covered over or mixed with clean fill, leaving no immediate evidence on the surface. Therefore, properties in question may be

<sup>•</sup>The survey was performed by members of the Measurement Applications and Development Group of the Health and Safety Research Division at Oak Ridge National Laboratory under U.S. DOE contract DE-AC05-840R21400.

drilled in search of former streambed material, even in the absence of surface contamination.

As a result of the Energy and Water Appropriations Act of Fiscal Year 1984, the property discussed in this report and properties in its vicinity contaminated with residues from the former MCW were included as a decontamination research and development project under the DOE Formerly Utilized Sites Remedial Action Program. As part of this project, DOE is conducting radiological surveys in the vicinity of the site to identify properties contaminated with residues derived from the MCW. The principal radionuclide of concern is thorium-232. The radiological surveys discussed in this report are part of that effort and were conducted, at the request of DOE, by members of the Measurement Applications and Development Group of the Oak Ridge National Laboratory.

A radiological survey of the private, residential property at 30 Long Valley Road, Lodi, New Jersey, was conducted during 1985, 1986, and 1987. The survey and sampling of the ground surface was carried out on October 23, 1985, and the follow-up subsurface investigations were performed on September 13-14, 1986 and on March 10 and June 12, 1987.

#### SURVEY METHODS

The radiological survey of the property included: (1) a gamma scan of the entire property outdoors, (2) collection of surface and subsurface soil samples, and (3) gamma profiles of auger holes. No indoor survey measurements were performed.

Using a portable gamma scintillation meter, ranges of measurements were recorded for areas of the property surface. If the gamma exposure rates were elevated, a biased soil sample was taken at the point showing the highest gamma radiation level. Systematic soil samples were taken at various locations on the property, irrespective of gamma radiation levels. These survey methods followed the plan outlined in Reference 1.

To define the extent of possible subsurface soil contamination, the auger holes were drilled to depths of approximately 2 m. A plastic pipe was placed in each hole, and a Nal scintillation probe was lowered inside the pipe. The probe was encased in a lead shield with a horizontal row of collimating slits on the side. This collimation allows measurement of gamma radiation intensities resulting from contamination within small fractions of the hole depth. Measurements were usually made at 15- or 30-cm intervals. If the gamma readings in the hole were elevated, a soil sample was scraped from the wall of the auger hole at the point showing the highest gamma radiation level. The auger hole loggings were used to select locations where further soil sampling would be useful. A split-spoon sampler was used to collect subsurface samples at known depths. In some auger holes, a combination of split-spoon sampling and side-wall scraping was used to collect samples. A comprehensive description of the survey methods and instrumentation has been presented in another report.<sup>2</sup>

#### SURVEY RESULTS

Applicable federal guidelines are summarized in Table 1.<sup>3</sup> The normal background radiation levels for the northern New Jersey area are presented in Table 2.<sup>4,5</sup> These data

are provided for comparison with survey results presented in this section. All direct measurement results presented in this report are gross readings; background radiation levels have not been subtracted. Similarly, background concentrations have not been subtracted from radionuclide concentrations measured in environmental samples.

#### Surface Gamma Radiation Levels

Gamma radiation levels measured during a gamma scan of the property surface are given in Fig. 1. Gamma exposure rates over the major portion of the property behind the house ranged from 5-9  $\mu$ R/h. Areas with higher levels existed generally to the south and west of the house ranging from 6 to 11  $\mu$ R/h, with four isolated spots ranging from 11 to 28  $\mu$ R/h. The south side of the driveway measured from 11 to 26  $\mu$ R/h.

#### Systematic and Biased Soil Samples

Systematic and biased soil samples were taken from various locations on the property for radionuclide analyses. Locations of the systematic (S) and biased (B) samples are shown in Fig. 2, with results of laboratory analyses provided in Table 3. Concentrations of radionuclides in the systematic samples were all within normal background levels for the northern New Jersey area (Table 2). Radionuclide concentrations for <sup>226</sup>Ra, <sup>232</sup>Th, and <sup>238</sup>U in biased soil samples ranged from 0.93 to 1.8 pCi/g, 3.1 to 13 pCi/g, and 1.2 to 2.1 pCi/g, respectively. Thorium-232 concentrations above DOE guidelines were found in soil samples B1A and B2A, with values of 13 and 6.3 pCi/g, respectively, between 0 and 15 cm. Based on the gamma surface measurements, the areal extent of the elevated concentrations for each was less than 4 m<sup>2</sup>. The average concentration and volume of residual radioactive material in this location were near or within the general DOE guidelines for soil when averaged over 100  $m^2$  (Table 1). However, to provide an increased margin of safety for the general public, DOE applies additional guidelines ("hot spot" criteria) for localized spots of residual radioactivity in areas less than 25  $m^2$ . These criteria require that radionuclide concentrations in localized spots of this size ( $<4 \text{ m}^2$ ) be less than 15 pCi/g in the surface layer (0 to 15 cm) and less than 45 pCi/g for each 15-cm layer below the surface layer.<sup>3</sup> Radionuclide conditions at this property were in compliance with the general guidelines and the "hot spot" criteria shown in Table 1.

#### Auger Hole Soil Samples and Gamma Logging

Varying thicknesses of subsurface soil were sampled from depths of 0 to 185 cm in auger (A) holes which were drilled at 9 separate locations indicated in Fig. 2. The results of analyses of these samples are given in Table 3. Concentrations of <sup>226</sup>Ra and <sup>232</sup>Th in soil samples from all auger holes ranged from 0.56 to 1.5 and 0.69 to 5.6 pCi/g, respectively; all values were well below DOE criteria (Table 1).

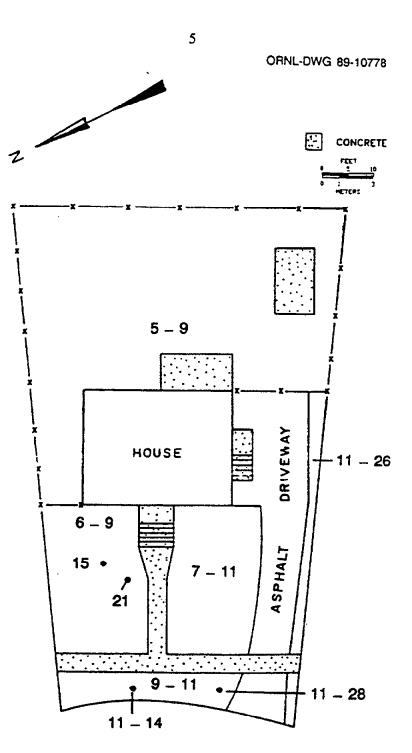
Gamma logging was performed in each of 8 auger holes to characterize and further define the extent of possible contamination. Soil conditions in A5 prevented collecting gamma data for this hole. The logging technique used in the other 7 auger holes is not radionuclide specific. However, logging data, in conjunction with soil analyses data, may be used to estimate regions of elevated radionuclide concentrations in auger holes when compared with background levels for the area. Following a comparison of these data, it appears that any shielded scintillator readings of 1000 cpm or greater generally indicate the presence of elevated concentrations of <sup>226</sup>Ra and/or <sup>232</sup>Th. Data from the gamma profiles of 8 logged auger holes are graphically represented in Fig. 3 through Fig. 10. Readings for all auger holes were near or below 1000 cpm.

#### SIGNIFICANCE OF FINDINGS

While some radiological measurements taken at 30 Long Valley Road were greater than background levels typically encountered in the northern New Jersey area, radiation levels and radionuclide concentrations do not exceed the applicable general federal guidelines or the "hot spot" criteria (Table 1).

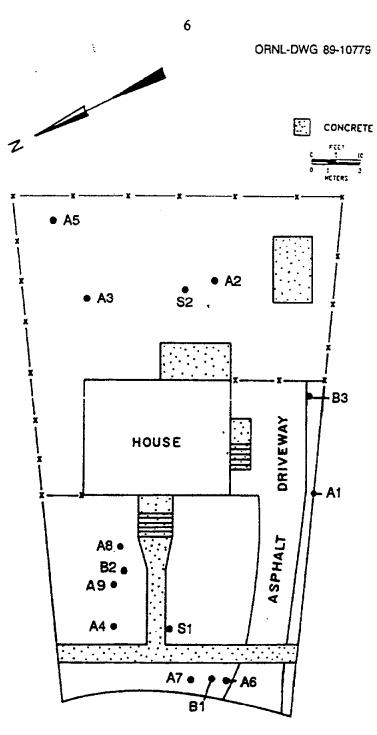
#### REFERENCES

- 1. W. D. Cottrell, ORNL, to A. J. Whitman, DOE/HQ, correspondence, "Radiological Survey of Private Properties in Lodi, New Jersey" (August 15, 1984).
- T. E. Myrick, B. A. Berven, W. D. Cottrell, W. A. Goldsmith, and F. F. Haywood, Procedures Manual for the ORNL Radiological Survey Activities (RASA) Program, Oak Ridge National Laboratory, ORNL/TM-8600 (April 1987).
- 3. U.S. Department of Energy, Guidelines for Residual Radioactive Material at Formerly Utilized Sites, Remedial Action Program and Remote Surplus Facilities Management Program Sites (Rev. 2, March 1987).
- 4. U.S. Department of Energy, Radiological Survey of the Middlesex Municipal Landfill, Middlesex, New Jersey, DOE/EV-00005/20 (April 1980).
- 5. T. E. Myrick, B. A. Berven, and F. F. Haywood, State Background Radiation Levels: Results of Measurements Taken During 1975-1979, Oak Ridge National Laboratory, ORNL/TM-7343 (November 1981).



#### 30 LONG VALLEY ROAD

Fig. 1. Gamma radiation levels (#R/h) measured on the surface at 30 Long Valley Road, Lodi, New Jersey (LJ045).



1.224

Á.

#### 30 LONG VALLEY ROAD

Fig. 2. Diagram showing locations of soil samples taken at 30 Long Valley Road, Lodi, New Jersey (LJ045).

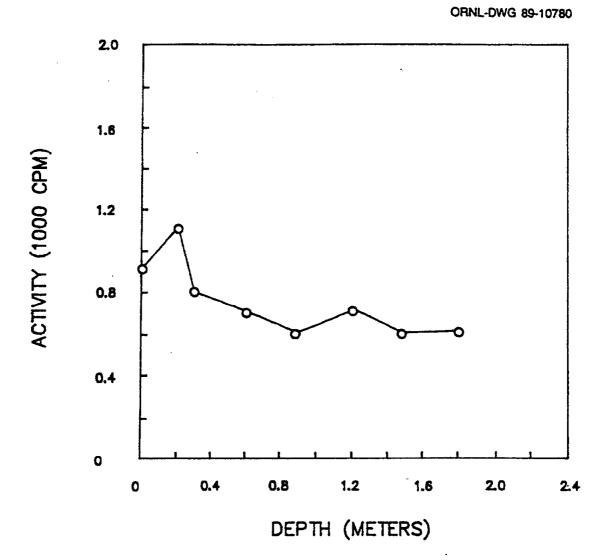


Fig. 3. Gamma profile for auger hole 1 (LJ045A1) at 30 Long Valley Road, Lodi, New Jersey.

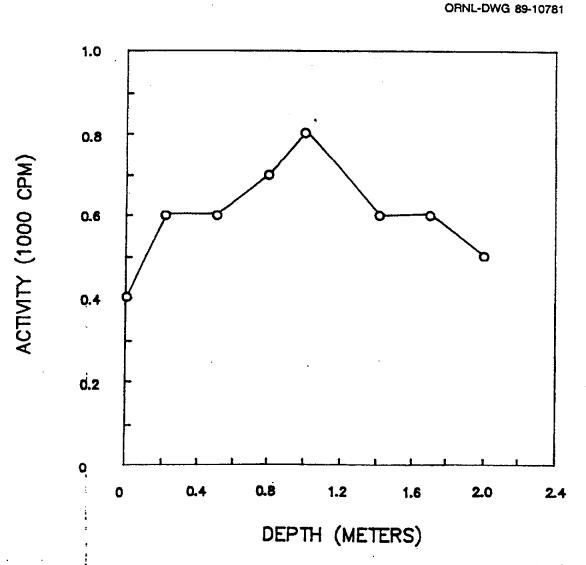


Fig. 4. Gamma profile for auger hole 2 (LJ045A2) at 30 Long Valley Road, Lodi, New Jersey.

ŧ

;

ż

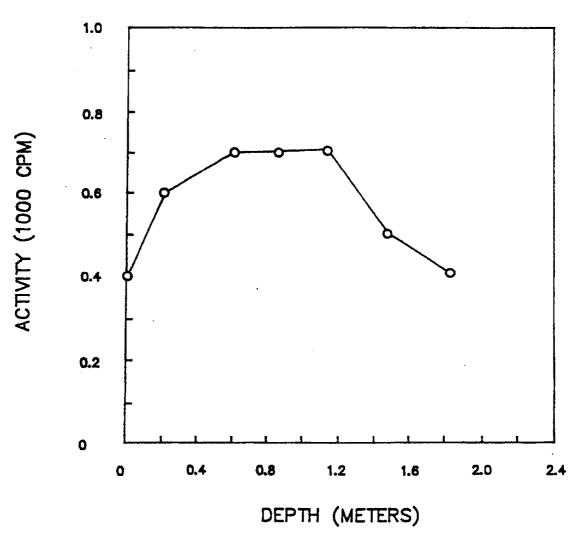


Fig. 5. Gamma profile for auger hole 3 (LJ045A3) at 30 Long Valley Road, Lodi, New Jersey.

ORNL-DWG 89-10782

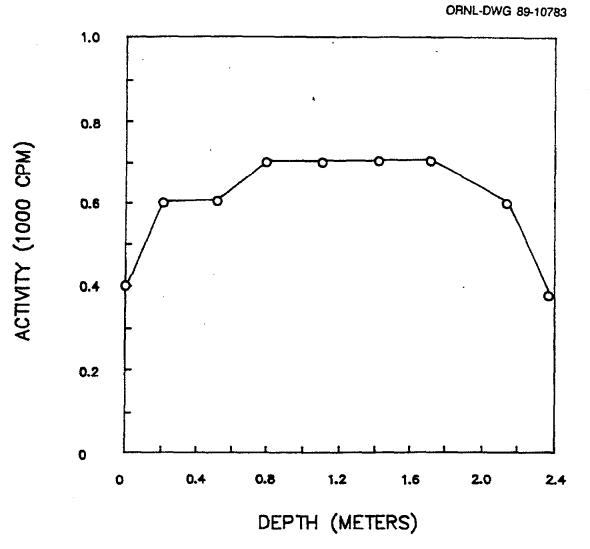


Fig. 6. Gamma profile for auger hole 4 (LJ045A4) at 30 Long Valley Road, Lodi, New Jersey.

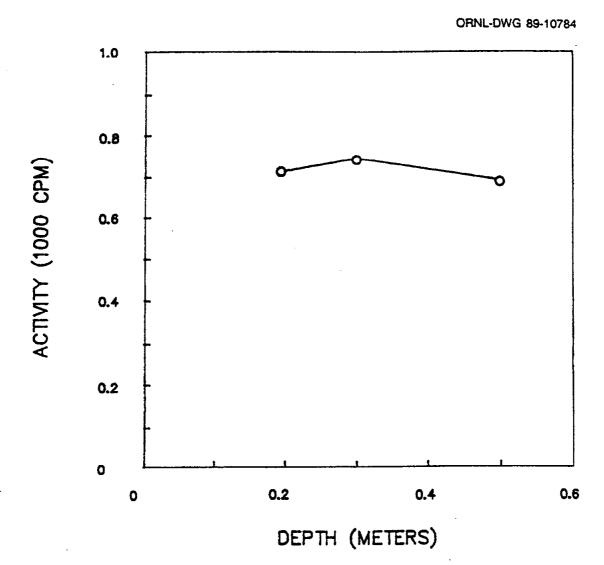


Fig. 7. Gamma profile for auger hole 6 (LJ045A6) at 30 Long Valley Road, Lodi, New Jersey.

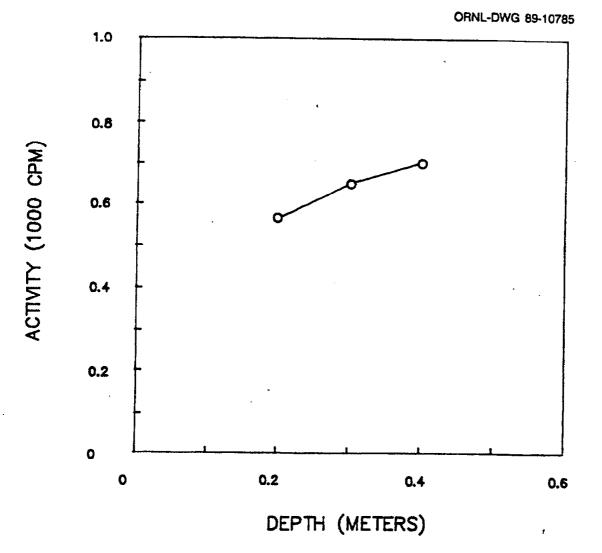


Fig. 8. Gamma profile for auger hole 7 (LJ045A7) at 30 Long Valley Road, Lodi, New Jersey.

÷

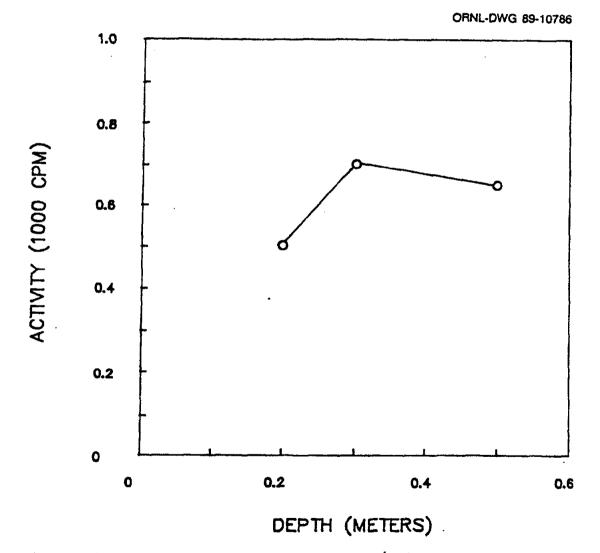


Fig. 9. Gamma profile for auger hole 8 (LJ045A8) at 30 Long Valley Road, Lodi, New Jersey.

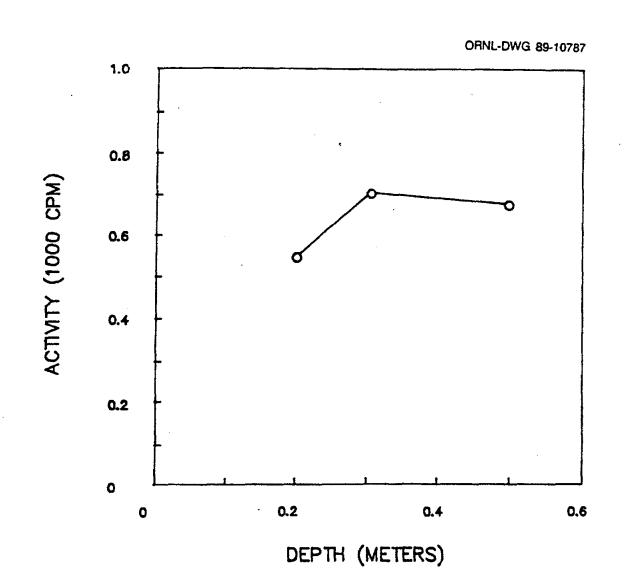


Fig. 10. Gamma profile for auger hole 9 (LJ045A9) at 30 Long Valley Road, Lodi, New Jersey.

Mode of exposure	Exposure conditions	Gui	deline value
Radionuclide concentrations in soil	Maximum permissible concen- tration of the following radionuclides in soil above background levels averaged over 100 m <sup>2</sup> area <sup>232</sup> Th <sup>230</sup> Th <sup>233</sup> Ra <sup>225</sup> Ra	5 pCi/g averaged over the first 15 cm of soil below the surface; 15 pCi/g when averaged over 15-cm thick soil layers more than 15 cm below the surface	
Guidelines for nonho- mogeneous contami- nation (used in ad- dition to the 100 m <sup>2</sup> guideline) <sup>b</sup>	Applicable to locations meet- ing the above criterion but ≤25 m <sup>2</sup> with significantly elevated concentrations of radionuclides		n limits for appli- hot spots" varying ollows: (pCi/g) <sup>c</sup> 50 30 15 10

Table 1. Applicable guidelines for protection against radiation<sup>a</sup>

#### \*Reference 3.

<sup>b</sup> Every reasonable effort shall be made to identify and remove any source which has a concentration exceeding 30 times the guideline value, irrespective of area."

<sup>226</sup>Ra only; for other radionuclides and subsurface values, see Reference 3.

Type of radiation measurement or sample	Radiation level or radionuclide concentration	
Gamma exposure rate at 1 m above ground surface (µR/h)	86	
Concentration of radionuclides		
in soil $(pCi/g)$		
<sup>232</sup> Th	0.9°	
<sup>238</sup> U	0.9°	
226Ra	0.9°	

Table 2.	Background	radiation	levels for	r the
	northern Ne	w Jersey	area -	

<sup>4</sup>These values represent an average of normal radionuclide concentrations in this part of the state. Actual values may fluctuate.

<sup>b</sup>Reference 4.

Reference 5.

a 1.	Death	Radionuclide concentration (pCi/g)		g)
Sample*	Depth (cm)	226 <sub>Ra</sub> b	232Thp	238Ur
		Systematic sample	esd	
<b>S</b> 1	0-15	$0.77 \pm 0.02$	$0.91 \pm 0.6$	0.84
<b>S</b> 2	0-15	$0.56 \pm 0.05$	$0.64 \pm 0.4$	0.63
		Biased samples	1	
BIA	0-15	$1.8 \pm 0.2$	$13 \pm 2$	2.0
BIB	15-30	$1.6 \pm 0.2$	9.9 ± 2	2.1
BIC	30-45	$1.0 \pm 0.07$	$3.1 \pm 0.3$	1.2
B2A	0-15	$1.3 \pm 0.1$	$6.3 \pm 0.3$	2.1
B2B	15-25	$1.4 \pm 0.1$	$6.7 \pm 0.1$	1.9
B3A	0-15	$0.93 \pm 0.1$	$3.9 \pm 0.7$	1.2
B3B	15-30	$0.96 \pm 0.1$	$3.6 \pm 0.9$	1.4
		Auger samples <sup>f</sup>		
AIA	0-30	1.1 ± 0.05	$4.4 \pm 0.4$	8
AIB	60-90	$0.71 \pm 0.04$	$0.93 \pm 0.1$	8
A2A	60-90	$1.1 \pm 0.1$	$0.92 \pm 0.08$	5
42B	120-150	$1.2 \pm 0.03$	$0.79 \pm 0.1$	
A2C	150-185	$0.67 \pm 0.04$	$0.69 \pm 0.1$	8
<b>A</b> 3A	15-45	$0.63 \pm 0.04$	$0.77 \pm 0.1$	8
43B	60-90	$1.5 \pm 0.04$	0.99 ± 0.2	E
<b>4</b> 4A	60-90	$0.74 \pm 0.04$	$1.0 \pm 0.3$	
A4B	135-165	$1.2 \pm 0.07$	$0.81 \pm 0.3$	8
<b>45</b> A	15-30	$0.61 \pm 0.1$	$0.73 \pm 0.5$	8
A5B	30-45	$0.56 \pm 0.03$	$0.75 \pm 0.1$	8
<b>15C</b>	45-60	$0.57 \pm 0.08$	$0.72 \pm 0.2$	8
<b>ASD</b>	60-75	$0.69 \pm 0.06$	$0.93 \pm 0.09$	8
ASE	75-90	$1.4 \pm 0.1$	$5.2 \pm 0.3$	1
<b>\</b> 5F	<del>9</del> 0-105	$1.3 \pm 0.4$	5.6 ± 0.5	8

Table 3.	Concentrations of radionuclides in soil at 30 I	ong Valley Road.
	Lodi, New Jersey (LJ045)	• • • • • • • •

Table 3. (Continued)

Sample <sup>*</sup>	Danth	Radion	clide concentration (pCi/g	3)
	Depth (cm)	224Rab	232Th	238Uc
A6A	0-15	$0.69 \pm 0.1$	1.9 ± 0.05	
A6B	15-30	$0.75 \pm 0.07$	$1.5 \pm 0.1$	8
A6C	30-45	$0.70 \pm 0.2$	$1.2 \pm 0.1$	1
A7A	0-15	0.72 ± 0.05	$1.2 \pm 0.1$	8
A7B	15-30	$0.67 \pm 0.1$	$1.1 \pm 0.2$	8
A7C	30-45	$0.74 \pm 0.2$	$1.0 \pm 0.06$	1
A8A	0-15	$0.79 \pm 0.04$	$1.0 \pm 0.2$	<b>1</b>
A8B	15-30	$0.76 \pm 0.07$	$1.0 \pm 0.2$	8
A8C	30-45	$0.73 \pm 0.09$	$0.95 \pm 0.2$	£
A9A	0-15	$0.69 \pm 0.04$	$0.83 \pm 0.2$	
A9B	15-30	$0.67 \pm 0.2$	$0.82 \pm 0.1$	8
A9C	30-45	$0.67 \pm 0.07$	$0.89 \pm 0.1$	8

\*Locations of soil samples are shown on Fig. 2.

<sup>b</sup>Indicated counting error is at the 95% confidence level  $(\pm 2\sigma)$ .

Total analytical error of measurement results is less than  $\pm 5\%$  (95% confidence level).

<sup>d</sup>Systematic samples are taken at locations irrespective of gamma exposure.

Biased samples are taken from areas shown to have elevated gamma exposure rates.

Auger samples are taken from holes drilled to further define the depth and extent of radioactive material. Holes may be drilled in either contaminated or uncontaminated regions.

÷

"Sample was not analyzed for <sup>238</sup>U.

#### ORNL/RASA-87/37

#### INTERNAL DISTRIBUTION

B. A. Berven
 R. F. Carrier
 W. D. Cottrell
 A. G. Croff
 J. W. Crutcher
 L. M. Floyd
 7-11. R. D. Foley
 M. W. Francis
 S. V. Kaye

14. P. Y. Lu

- 15. J. O. Mynatt
- 16. P. T. Owen 17-19. R. E. Swaja
  - 20. J. K. Williams

  - 21. Central Research Library
  - IR&A Publications Office
     Laboratory Records RC
  - 24. Y-12 Technical Library

#### EXTERNAL DISTRIBUTION

- J. D. Berger, Oak Ridge Associated Universities, P.O. Box 117, Oak Ridge, TN 37831
- 26. R. W. Doane, Eberline, Inc., 800 Oak Ridge Turnpike, P.O. Box 350, Oak Ridge, Tn 37831
- 27. J. J. Fiore, U.S. Department of Energy, 19901 Germantown Road, Germantown, MD 20874
- 28-30. G. K. Hovey, Bechtel National, Inc., 800 Oak Ridge Turnpike, P.O. Box 350, Oak Ridge, TN 37831
  - 31. L. R. Levis, Roy F. Weston, Inc., 20030 Century Blvd., Germantown, MD 20874
  - 32. G. P. Turi, U.S. Department of Energy, 19901 Germantown Road, Germantown, MD 20874
  - 33. J. W. Wagoner, U.S. Department of Energy, 19901 Germantown Road, Germantown, MD 20874
- 34-36. Andrew Wallo III, U.S. Department of Energy, 19901 Germantown Road, Germantown, MD 20874
  - 37. Office of Assistant Manager, Energy Research and Development, Oak Ridge Operations Office, P.O. Box 2001, Oak Ridge, TN 37831-8600
- 38-39. Office of Scientific and Technical Information, DOE, P.O. Box 62, Oak Ridge, TN 37831