M-718

Formerly Utilized Sites Remedial Action Program (FUSRAP)

ADMINISTRATIVE RECORD

for the Maywood Site, New Jersey



US Army Corps of Engineers®

N-718

ORNL/RASA-88/77

HEALTH AND SAFETY RESEARCH DIVISION

Waste Management Research and Development Programs (Activity No. AH 10 05 00 0; NEAH001)

RESULTS OF THE RADIOLOGICAL SURVEY AT GREG'S AUTO EMPORIUM, 60 STATE HIGHWAY 46, LODI, NEW JERSEY (LJ089)

R. D. Foley and L. M. Floyd

[8

Date Published - November 1989

Investigation Team

R. E. Swaja – Measurement Applications and Development Manager W. D. Cottrell – FUSRAP Project Director R. D. Foley – Field Survey Supervisor

Survey Team Members

A. C. Butler*	W. H. Shinpaugh [†]
R. A. Mathis	P. F. Tiner
J. L. Quillen	M. E. Wardt
	Winton

*Former Employee of Martin Marietta Energy Systems, Inc. †Stone Associates

Work performed by the MEASUREMENT APPLICATIONS AND DEVELOPMENT GROUP

> Prepared by the OAK RIDGE NATIONAL LABORATORY Oak Ridge, Tennessee 37831-6285 operated by MARTIN MARIETTA ENERGY SYSTEMS, INC. for the U. S. DEPARTMENT OF ENERGY under contract DE-AC05-84OR21400

CONTENTS

ł

Level -

LIST OF FIGURES	•	•••	•	٠	•	•	•	•	•	•	•	•	٠	•	•	•	•	•	v
LIST OF TABLES	•	•••	•	•	•	•	•	•	•	•	•	•	•	•	•	•	•		vii
ACKNOWLEDGMENTS	•		•	•	•	•	•	•	•	•	•	•	•	•	•	•	•	•	ix
ABSTRACT																			
INTRODUCTION	•	• •	٠	•	•	•	•	•	•	•	•	•	•	•	•	•	•	•	1
SURVEY METHODS	•		•	•	•	•		•	•	•	•	•	•	•	•	•	•	•	2
SURVEY RESULTS	•		•	•	•	•	•	•	•	•	•	٠	•	•	•	•	•	•	2
Gamma Radiation Levels	•			•			•		•	•	•	•	•	•				•	3
Systematic Soil Samples			•	•	•	•	•	•	•	•	•	•	•	•	•	٠	•	•	3
Auger Hole Gamma Scan and	Lo	oggi	ng	•	•	•	•	•	•	•	•	•	•	•	•	•	•	•	3
SIGNIFICANCE OF FINDINGS			•	•		•	•	•	•	•	•	•	•	•	•	•	•	•	3
REFERENCES			•				•	•	•		•	•	•	•	•	•			4

LIST OF FIGURES

1	Gamma radiation levels $(\mu R/h)$ measured on the surface at Greg's Auto Emporium, 60 State Highway 46, Lodi, New Jersey (LJ089), with corresponding measurements one meter above the surface where indicated		5
2	Diagram showing locations of soil samples taken at Greg's Auto Em- porium, 60 State Highway 46, Lodi, New Jersey (LJ089)		
3	Gamma profile for auger hole 1 (LJ089A1) at Greg's Auto Emporium, 60 State Highway 46, Lodi, New Jersey	•	7

v

1.78

LIST OF TABLES

•

1	Applicable guidelines for protection against radiation \ldots \ldots \ldots	8
2	Background radiation levels for the northern New Jersey area \ldots .	8
3	Concentrations of radionuclides in soil at Greg's Auto Emporium, 60 State Highway 46, Lodi, New Jersey (LJ089)	9

ļ

ACKNOWLEDGMENTS

Research for this project was sponsored by the Division of Facility and Site Decommissioning Projects, U.S. Department of Energy, under contract DE-AC05-84OR21400 with Martin Marietta Energy Systems, Inc. The authors wish to acknowledge the support of J. E. Baublitz, Acting Director, Office of Remedial Action and Waste Technology; J. J. Fiore, Director, Division of Facility and Site Decommissioning Projects; and members of their staffs. The authors also appreciate the contributions of J. L. Rich, S. W. Hawthorne, and L. J. Jeffers of the Publications Division; M. S. Uziel of the Environmental Remediation Group; D. A. Roberts and T. R. Stewart of the Measurement Applications and Development Group; A. C. Butler, former employee of Martin Marietta Energy Systems, Inc.; and W. H. Shinpaugh and M. E. Ward of Don Stone Associates for participation in the collection, analyses, editing, and reporting of data for this survey.

ABSTRACT

Maywood Chemical Works (MCW) of Maywood, New Jersey, generated process wastes and residues associated with the production and refining of thorium and thorium compounds from monazite ores from 1916 to 1956. MCW supplied rare earth metals and thorium compounds to the Atomic Energy Commission and various other government agencies from the late 1940s to the mid-1950s. Area residents used the sandlike waste from this thorium extraction process mixed with tea and cocoa leaves as mulch in their yards. Some of these contaminated wastes were also eroded from the site into Lodi Brook. At the request of the U.S. Department of Energy (DOE), a group from Oak Ridge National Laboratory conducts investigative radiological surveys of properties in the vicinity of MCW to determine whether a property is contaminated with radioactive residues, principally ²³²Th, derived from the MCW site. The survey typically includes direct measurement of gamma radiation levels and soil sampling for radionuclide analyses. The survey of this site, Greg's Auto Emporium, 60 State Highway 46, Lodi, New Jersey (LJ089), was conducted during 1988.

Results of the survey demonstrated no radionuclide concentrations in excess of the DOE Formerly Utilized Sites Remedial Action Program criteria. The radionuclide distributions were not significantly different from normal background levels in the northern New Jersey area.

RESULTS OF THE RADIOLOGICAL SURVEY AT GREG'S AUTO EMPORIUM, 60 STATE HIGHWAY 46, LODI, NEW JERSEY (LJ089)*

INTRODUCTION

From 1916 to 1956, process wastes and residues associated with the production and refining of thorium and thorium compounds from monazite ores were generated by the Maywood Chemical Works (MCW), Maywood, New Jersey. During the latter part of this period, MCW supplied rare earth metals and thorium compounds to various government agencies. In the 1940s and 1950s, MCW produced thorium and lithium, under contract, for the Atomic Energy Commission (AEC). These activities ceased in 1956, and, approximately three years later, the 30-acre real estate was purchased by the Stepan Company. The property is located at 100 Hunter Avenue in a highly developed area in Maywood and Rochelle Park, Bergen County, New Jersey.

During the early years of operation, MCW stored wastes and residues in lowlying areas west of the processing facilities. In the early 1930s, these areas were separated from the rest of the property by the construction of New Jersey State Highway 17. The Stepan property, the interim storage facility, and several vicinity properties have been designated for remedial action by the U.S. Department of Energy (DOE).

The waste produced by the thorium extraction process was a sandlike material containing residual amounts of thorium and its decay products, with smaller quantities of uranium and its decay products. During the years 1928 and 1944 to 1946, area residents used these process wastes mixed with tea and cocoa leaves as mulch in their lawns and gardens. In addition, some of the contaminated wastes were apparently eroded from the site into Lodi Brook and carried downstream.

Lodi Brook is a small stream flowing south from Maywood with its headwaters near the Stepan waste storage site. Approximately 150 ft after passing under State Route 17, the stream has been diverted underground through concrete or steel culverts until it merges with the Saddle River in Lodi, New Jersey. Only a small section near Interstate 80 remains uncovered. From the 1940s to the 1970s when the stream was being diverted underground, its course was altered several times. Some of these changes resulted in the movement of contaminated soil to the surface of a few properties, where it is still in evidence. In other instances, the contaminated soil was covered over or mixed with clean fill, leaving no immediate evidence on the surface. Therefore, properties in question may be drilled in search of former streambed material, even in the absence of surface contamination.

As a result of the Energy and Water Appropriations Act of Fiscal Year 1984, the property discussed in this report and properties in its vicinity contaminated

^{*}The survey was performed by members of the Measurement Applications and Development Group of the Health and Safety Research Division at Oak Ridge National Laboratory under DOE contract DE-AC05-84OR21400.



with residues from the former MCW were included as a decontamination research and development project under the DOE Formerly Utilized Sites Remedial Action Program. As part of this project, DOE is conducting radiological surveys in the vicinity of the site to identify properties contaminated with residues derived from the MCW. The principal radionuclide of concern is thorium-232. The radiological surveys discussed in this report are part of that effort and were conducted, at the request of DOE, by members of the Measurement Applications and Development Group of the Oak Ridge National Laboratory.

A radiological survey of the commercial property at 60 State Highway 46, Lodi, New Jersey, was conducted during 1988. The survey and sampling of the ground surface were carried out on May 10, 1988, and the follow-up subsurface investigation was performed on June 5, 1988.

SURVEY METHODS

The radiological survey of the property included: (1) a gamma scan of the entire property outdoors, both at the surface and one meter above the surface, (2) collection of soil samples, and (3) gamma profiles of auger holes. No indoor survey measurements were performed.

Using a portable gamma scintillation meter, ranges of measurements were recorded for areas of the property surface and one meter above the surface. Systematic soil samples were taken at various locations on the property, irrespective of gamma radiation levels.

To define the extent of possible subsurface soil contamination, auger holes were drilled to depths of approximately 7.3 m. A plastic pipe was placed in each hole, and a NaI scintillation probe was lowered inside the pipe. The probe was encased in a lead shield with a horizontal row of collimating slits on the side. This collimation allows measurement of gamma radiation intensities resulting from contamination within small fractions of the hole depth. Measurements were usually made at 15- or 30-cm intervals. If the gamma readings in the hole were elevated, a soil sample was scraped from the wall of the auger hole at the point showing the highest gamma radiation level. The auger hole loggings were used to select locations where further soil sampling would be useful. A split-spoon sampler was used to collect subsurface samples at known depths. In some auger holes, a combination of splitspoon sampling and side-wall scraping was used to collect samples. These survey methods followed the plan outlined in Reference 1. A comprehensive description of the survey methods and instrumentation has been presented in another report.²

SURVEY RESULTS

Applicable federal guidelines are summarized in Table 1.³ The normal background radiation levels for the northern New Jersey area are presented in Table 2.^{4,5} These data are provided for comparison with survey results presented in this report. All direct measurement results presented in this report are gross readings; background radiation levels have not been subtracted. Similarly, background concentrations have not been subtracted from radionuclide concentrations measured in environmental samples.

Gamma Radiation Levels

Gamma radiation levels measured during a gamma scan of the surface of the property are given in Fig. 1, with corresponding measurements one meter above the surface where indicated. Gamma exposure rates over the major portion of the property ranged from 4 to 9 μ R/h. One-meter measurements were 7 and 9 μ R/h; the normal background level at one meter is 8 μ R/h for the northern New Jersey area (Table 2). The highest gamma level was found at the foundation of the auto shop on the western side, measuring 12 μ R/h. This slight elevation in gamma levels is typical of the naturally occurring radioactive substances present in bricks, concrete, granite, and other such materials used in paving and building construction. Otherwise, none of the measurements were elevated.

Systematic Soil Samples

Systematic soil samples were taken from various locations on the property for radionuclide analyses. Locations of the systematic (S) samples are shown in Fig. 2, with results of laboratory analyses provided in Table 3. Concentrations of radium, thorium, and uranium in these samples ranged from 0.41 to 0.60 pCi/g, 0.57 to 1.3 pCi/g, and 0.54 to <2.5 pCi/g, respectively. All samples were below DOE criteria (Table 1) and were not significantly different from normal background levels for the northern New Jersey area (Table 2).

Auger Hole Gamma Scan and Logging

Four auger holes (A) were drilled to varying depths of 3 to 7.3 m at separate locations indicated in Fig. 2. Gamma logging was performed in each of these holes to characterize and further define the extent of possible contamination. The logging technique used here is not radionuclide specific. However, logging data, in conjunction with soil analyses data, have previously been used to estimate regions of elevated radionuclide concentrations in auger holes when compared with background levels for the area. Following a comparison of these data, it appears that any shielded scintillator readings of 1000 counts per minute (cpm) (or unshielded readings of 6000 cpm) or greater generally indicate the presence of elevated concentrations of 226 Ra and/or 232 Th. Data from the gamma profile of logged auger hole 1 are graphically represented in Fig. 3. Auger hole 1 was drilled to a depth of 5.2 m. Readings in this hole were well below 1000 cpm (shielded), ranging from 472 to 658 cpm. All readings were below 3400 cpm (unshielded) in the other three auger holes drilled to depths of 6.1 m, 7.3 m, and 3.0 m; therefore, no soil samples were taken for analyses.

SIGNIFICANCE OF FINDINGS

Measurements and results of soil sample analyses taken at 60 State Highway 46 indicate that the property contained no radionuclide concentrations above DOE guideline values. The radionuclide distributions on this property were not significantly different from normal background levels for the northern New Jersey area. The slight elevations in radionuclide levels are typical of the naturally occurring radioactive substances present in bricks, concrete, granite, and other such materials used in paving and building construction.

REFERENCES

- 1. W. D. Cottrell, ORNL, to A. J. Whitman, DOE/HQ, correspondence, "Radiological Survey of Private Properties in Lodi, New Jersey" (August 15, 1984).
- T. E. Myrick, B. A. Berven, W. D. Cottrell, W. A. Goldsmith, and F. F. Haywood, Procedures Manual for the ORNL Radiological Survey Activities (RASA) Program, Oak Ridge National Laboratory, ORNL/TM-8600 (April 1987).
- 3. U.S. Department of Energy, Guidelines for Residual Radioactive Material at Formerly Utilized Sites Remedial Action Program and Remote Surplus Facilities Management Program Sites (Rev. 2, March 1987).
- 4. U.S. Department of Energy, Radiological Survey of the Middlesex Municipal Landfill, Middlesex, New Jersey, DOE/EV-00005/20 (April 1980).
- 5. T. E. Myrick, B. A. Berven, and F. F. Haywood, State Background Radiation Levels: Results of Measurements Taken During 1975-1979, Oak Ridge National Laboratory, ORNL/TM-7343 (November 1981).

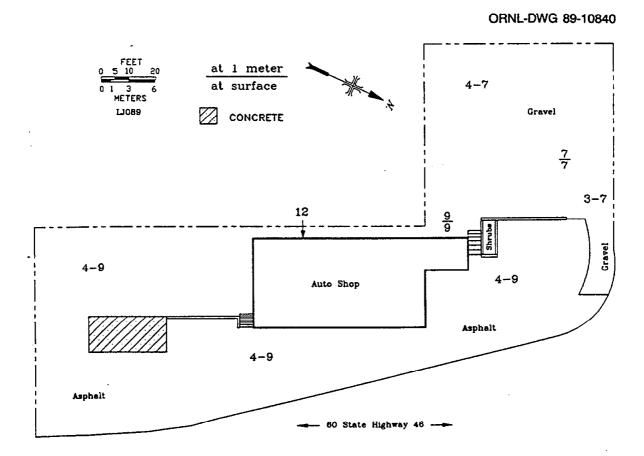


Fig. 1. Gamma radiation levels (μ R/h) measured on the surface at Greg's Auto Emporium, 60 State Highway 46, Lodi, New Jersey (LJ089), with corresponding measurements one meter above the surface where indicated.

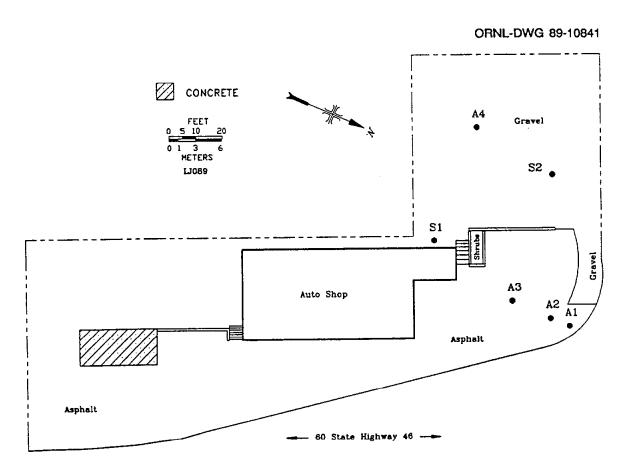


Fig. 2. Diagram showing locations of soil samples taken at Greg's Auto Emporium, 60 State Highway 46, Lodi, New Jersey (LJ089).

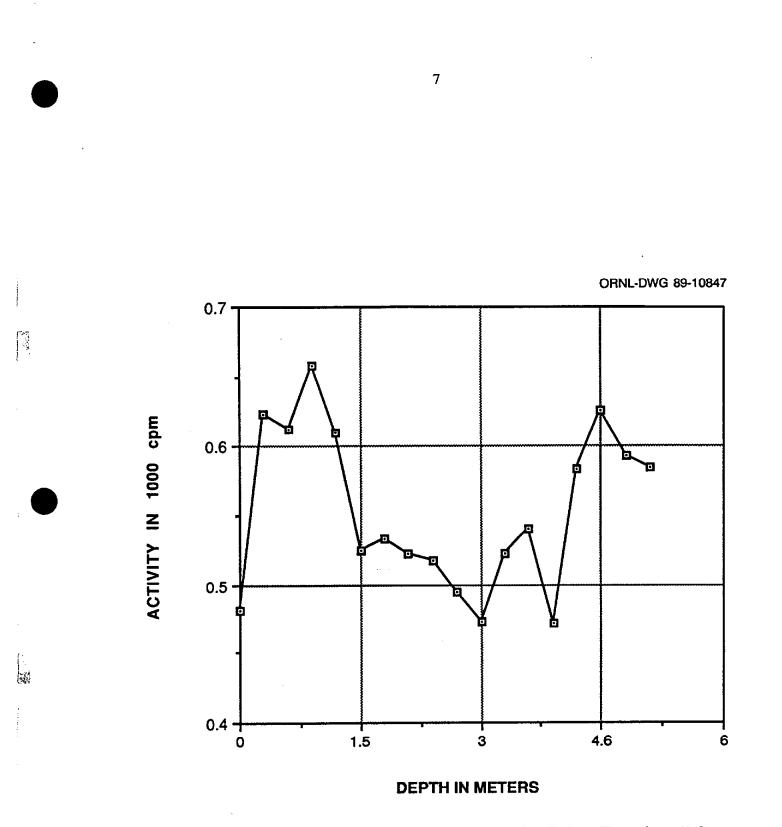


Fig. 3. Gamma profile for auger hole 1 (LJ089A1) at Greg's Auto Emporium, 60 State Highway 46, Lodi, New Jersey.

i.

Mode of exposure	Exposure conditions	Guideline value				
Radionuclide concen- trations in soil	Maximum permissible con- centration of the follow- ing radionuclides in soil above background levels averaged over 100 m ² area ²³² Th ²³⁰ Th ²²⁸ Ra ²²⁶ Ra	5 pCi/g averaged over the first 15-cm of soil below the sur- face; 15 pCi/g when averaged over 15-cm thick soil layers more than 15 cm below the surface				
	238U	Derived (site specific)				

Table 1.	Applicable	guidelines	for	protection	against	radiation ^a
Tanie T.	reppicedore	5 Guidomios	101	Protocilon		

"Reference 3.

Table 2. Background radiation levels for the
northern New Jersey area

Type of radiation measurement or sample	Radiation level or radionuclide concentration ^a				
Gamma exposure at 1 m above ground surface (µR/h)	8 ⁶				
Concentration of radionuclides in soil (pCi/g) ²²⁶ Ra ²³² Th	0.9° 0.9°				
238U	0.9°				

"These values represent an average of normal radionuclide concentrations in this part of the state. Actual values may fluctuate.

^bReference 4.

Reference 5.

		Radionucl	lide concentratio	on (pCi/g)
Sample ^a	Depth (cm)	²²⁶ Ra ^b	$^{232}\mathrm{Th}^{b}$	238Ub
		Systematic san	nples ^c	
S1A S1B S2A S2B	$0-15 \\ 15-30 \\ 0-15 \\ 15-30$	0.41 ± 0.02 0.41 ± 0.005 0.60 ± 0.03 0.59	$\begin{array}{c} 1.3 \ \pm 0.03 \\ 0.57 {\pm} 0.01 \\ 0.69 {\pm} 0.07 \\ 0.67 {\pm} 0.01 \end{array}$	$<\!$

Table 3. Concentrations of radionuclides in soil at Greg's Auto Emporium, 60 State Highway 46, Lodi, New Jersey (LJ089)

... t. B. B.

in the second se

^aLocations of soil samples are shown on Fig. 2. ^bIndicated counting error is at the 95% confidence level $(\pm 2\sigma)$. ^cSystematic samples are taken at locations irrespective of gamma exposure rates.

INTERNAL DISTRIBUTION

- 1. B. A. Berven 2. R. F. Carrier
- 3. W. D. Cottrell
- 4. A. G. Croff
- 5. J. W. Crutcher
- 6. L. M. Floyd
- 7–11. R. D. Foley
- 12. S. V. Kaye

- 13. P. Y. Lu
- 14. P. T. Owen
- 15–17. R. E. Swaja
 - 18. J. K. Williams
 - 19. Central Research Library
 - 20. IR&A Publications Office 21. Laboratory Records – RC
 - 22. Y-12 Technical Library

EXTERNAL DISTRIBUTION

- J. D. Berger, Oak Ridge Associated Universities, P.O. Box 117, Oak Ridge, TN 37831
- 24. R. W. Doane, Eberline, Inc., 800 Oak Ridge Turnpike, P.O. Box 350, Oak Ridge, Tn 37831
- 25. J. J. Fiore, U.S. Department of Energy, 19901 Germantown Road, Germantown, MD 20874
- 26-28. G. K. Hovey, Bechtel National, Inc., 800 Oak Ridge Turnpike, P.O. Box 350, Oak Ridge, TN 37831
 - 29. L. R. Levis, Roy F. Weston, Inc., 20030 Century Blvd., Germantown, MD 20874
 - 30. G. P. Turi, U.S. Department of Energy, 19901 Germantown Road, Germantown, MD 20874
 - 31. J. W. Wagoner, U.S. Department of Energy, 19901 Germantown Road, Germantown, MD 20874
- 32-34. Andrew Wallo III, U.S. Department of Energy, 19901 Germantown Road, Germantown, MD 20874
 - 35. Office of Assistant Manager, Energy Research and Development, Oak Ridge Operations Office, P.O. Box 2001, Oak Ridge, TN 37831-8600
- 36-37. Office of Scientific and Technical Information, DOE, P.O. Box 62, Oak Ridge, TN 37831